





Proudly Bringing You Canada at Its Best

Land and culture are woven into the tapestry of Canada's history and the Canadian spirit. The richness of our great country is celebrated in a network of protected places that allow us to understand the land, people and events that shaped Canada.

Some things are irreplaceable. Your support is vital in protecting the ecological and commemorative integrity of these natural areas and symbols of our past, so they will endure, intact and vibrant, into the future.

Discover for yourself the many wonders, adventures and learning experiences that await you in Canada's national parks, national historic sites, historic canals and national marine conservation areas. Help us keep them healthy and whole – for their sake, and ours.



Our Mission

Parks Canada's mission is to ensure that Canada's national parks, national historic sites and related heritage areas are protected and presented for present and future generations.

These nationally significant examples of Canada's natural and cultural heritage reflect Canadian values, identity, and pride.

SUMMARY

The Lachine Canal National Historic Site Parks Canada / A. Kedl

SUMMARY

QUÉBEC GREATER AREA Artillery Park National Historic Site	. (
Cartier-Brébeuf National Historic Sitep. Old Port of Québec Interpretation Centrep.	. 1(
MONTRÉAL GREATER AREA	
Sir George-Étienne Cartier National Historic Sitep.	. 14
The Fur Trade at Lachine National Historic Site	. 16
Sainte-Anne-de-Bellevue Canal National Historic Site	. 10
LANAUDIÈRE TOURIST REGION	
Sir Wilfrid Laurier National Historic Sitep.	. 2
LAURENTIANS TOURIST REGION	
Carillon Canal National Historic Sitep. Carillon Barracks National Historic Sitep.	. 22
ABITIBI-TÉMISCAMINGUE TOURIST REGION	
Fort Témiscamingue National Historic Sitep.	. 24
OUTAOUAIS TOURIST REGION	
Manoir Papineau National Historic Sitep.	. 26
MONTÉRÉGIE TOURIST REGION	
Battle of the Châteauguay National Historic Sitep. Coteau-du-Lac National Historic Sitep.	. 28
Fort Lennox National Historic Sitep.	. 34 . 34
Fort Chambly National Historic Site	. 36
Chambly Canal National Historic Sitep. Saint-Ours Canal National Historic Sitep.	. 38 ર
EASTERN TOWNSHIPS TOURIST REGION	. 5
Louis S. St. Laurent National Historic Sitep.	. 40
CHAUDIÈRE-APPALACHES TOURIST REGION	
Lévis Forts National Historic Sitep.	. 42
Grosse Île and the Irish Memorial National Historic Site	. 44
BAS-SAINT-LAURENT TOURIST REGION	
Pointe-au-Père Lighthouse National Historic Sitep.	. 46
Saguenay–St. Lawrence Marine Park	. 54
GASPÉSIE TOURIST REGION Forillon National Parkp.	1
Battle of the Restigouche National Historic Sitep.	. 50
DUPLESSIS TOURIST REGION	
Mingan Archipelago National Park Reservep.	. 5
MANICOUAGAN TOURIST REGION	
Saguenay—St. Lawrence Marine Parkp. Cap-de-Bon-Désir Interpretation and Observation Centrep.	. 54
Marine Environnement Discovery Centerp.	. 50 . 56
CHARLEVOIX TOURIST REGION	
Saguenay–St. Lawrence Marine Parkp.	. 54
Pointe-Noire Interpretation and Observation Centrep.	. 5
MAURICIE TOURIST REGION	
Forges du Saint-Maurice National Historic Sitep.	. 58
La Mauricie National Parkp.	. 60







Contact individual sites for information on the facilities and services provided for people with disabilities.

People unable to read or to consult this guide can contact Parks Canada at:

1 888 773-8888 (Canada and United States) (905) 426-9684

(Quebec City region and overseas)



A proud partner of Kéroul, Parks Canada supports the development of heritage tourism for people with disabilities.

An Unforgettable Experience!

In keeping with its goal of providing unique natural and cultural experiences for its visitors, Parks Canada makes every effort to offer unique activities to Canadians and tourists from abroad.

Visiting a National Park or National Historic Site of Canada in Quebec is visiting the past and exploring unique, authentic and highly valued ecological regions.

From 2004 to 2008, Canada celebrates French presence in North America. Those four years are a perfect opportunity to discover a number of sites and relive several episodes from this significant era.



- Parks Canada / N. Boisvert
- 2 Fort Chambly National Historic Site of Parks Canada / N. Raiotte
- 3 La Mauricie National Park of Canada Parks Canada / J. Pleau

(mail)

PARKS CANADA

3 Passage du Chien-d'Or P.O. Box 6060, Haute-Ville Québec, Quebec G1R 4V7



(telephone)

Tourist Information 1 888 773-8888 (Canada and United States)

Camping reservation 1 877 737-3783

TTY (Tourist information and camping reservation) 1 866 787-6221

(905) 426-9684 (Overseas)



(418) 649-6140





(Web) www.pc.qc.ca

SUGGESTIONS FOR SPENDING A FEW **HOURS – OR EVEN A FEW DAYS!**

This handy guidebook is filled with suggestions for special outings and one-of-a-kind family activities. It presents the National Parks and National Historic Sites of Canada according to their location in Quebec's tourist regions.

Use the guidebook to discover the attractions and special activities offered at each site. You'll find a mine of information to help you plan your visit, including location, hours of operation, entrance fees and complementary services. Be sure to check the sections entitled "Enjoy Your Visit to the Fullest," which list other things to do and see in the vicinity. You'll find all you need to plan an outing or trip that lives up to your every expectation.

PERSONALIZED SERVICE

Are you passing through Old Québec? While you're there, visit Parks Canada Tourist Information Centre. located at 3 Passage du Chien-d'Or. Our staff will be happy to answer your questions and provide you with all the informational literature you need about the National Parks and National Historic Sites of Canada.

Parks Canada in Ouebec Experience Its Vastness. Conserve Its Richness.



Services are offered in French and English.

For additional tourism, lodging or restaurant

1 877 266-5687 or www.bonjourguebec.com.

information, contact Tourisme Québec at

Quality services offered in exceptional environments Parks Canada / L. Hamel

USED IN THE GUIDE

PICTOGRAMS

Snack bar





Picnic area



Parking for cars and minibuses



Parking for buses



Camping

1 Saguenay-St.Lawrence Marine Park

ARTILLERY PARK

NATIONAL HISTORIC SITE OF CANADA

ENJOY YOUR VISIT TO THE FULLEST

- Stroll along Québec's fortifications and in the courtyard of the New Barracks nearby. Enjoy an unobstructed view out over the St. Lawrence River and the city of Québec, designated a historic treasure by UNESCO. Along your way, you'll come across ramparts, ditches, counterscarp walls, gates, squares, posterns, bastions, curtain walls, and cannons.
- Within the site, you can visit the Les Dames de Soie Doll Economuseum. Here, the crafting of collectable dolls is demonstrated, including mould-making, face-drawing, and the creation of clothes and hairstyles.

SERVICES





At the corner of Rue Saint-Jean and Rue d'Auteuil in Old Québec, near the St. John Gate.

An important barracks and military storage site built in the colonial era, Artillery Park was an integral part of the defensive works surrounding Québec, a city strategically established on the edge of the river. Visit three historic buildings featuring unique architecture: the Dauphine Redoubt (1712), the Officers' Quarters (1818), and the Arsenal Foundry (1903). Take a visual ramble through the city of yesteryear and view By and Duberger's impressive scale model built in 1808.

HOURS

◆ April 1 to October 8 Daily 10 a.m. to 5 p.m.

ENTRANCE FEES

Subject to change. For further details, call or consult the Website.

Adult: \$4 Senior (65 and over): \$3.50 Child (6 to 16): \$2 Family: \$10



(418) 648-4205



(418) 648-4825



www.pc.gc.ca/artillery

The officers' mess kitchen





COMPANY'S COMING!

A cook making soup, a servant passing around bread in the officers' mess kitchen, an English officer or his wife welcoming you into the Officers' Quarters, and a soldier from the Compagnies Franches de la Marine "at home" in a barrack-room – all these colonial-era characters who once lived on the site have a lot to show you. Don't miss these unusual encounters!

July 2 to August 27

DO YOU LOVE THE SMELL OF GUNPOWDER -IN THE AFTERNOON?

In the agora at the entrance of the park, see soldiers from the Compagnies Franches de la Marine perform musket practice using real black powder. And, on a guided tour, they'll be happy to help you discover 250 years of occupation of the site.

Afternoons, from July 2 to August 27

You can also visit the site using an audio-guide.

FORTIFICATIONS OF QUÉBEC

NATIONAL HISTORIC SITE OF CANADA

ENJOY YOUR VISIT TO THE FULLEST

- Stroll down the neighbouring streets and revel in the charm of the historic homes. Linger at one of the numerous cafés you'll encounter along the
- Play chess outdoors with giant pieces!
- Visit nearby Artillery Park National Historic Site of Canada and enjoy costumed interpretation activities and period buildings.
- Learn more about the archaeological digs in search of the vestiges of the Saint-Louis Forts and Châteaux under the Dufferin Terrace! Every day throughout the summur season between 11:00 a.m. and 7:00 p.m.

SERVICES





At the foot of Côte de la Citadelle, on Rue Saint-Louis, in Old Québec, near the St. Louis Gate.

A gated rampart and a thousand and one vestiges of military structures: you are now plunged into Québec, colonial Canada's first fortified site. The fortifications bear witness to the evolution of Québec's defences from the 17th to the 19th century. Today, as the only fortified city in North America, Québec has earned a place on UNESCO's list of world heritage sites. There's no lack of good reasons for entering the walls - and the secrets - of this city that played a pivotal role in controlling access to the country's main waterways.

HOURS

May 8 to October 8 Daily 10 a.m. to 5 p.m.

ENTRANCE FEES

Subject to change. For further details, call or consult the Website.

Adult: \$4 Senior (65 and over): \$3.50 Child (6 to 16): \$2 Family: \$10



(418) 648-7016



(418) 648-7872



www.pc.gc.ca/fortifications

On a guided walk of the Fortifications of Québec Parks Canada / E. Kedl



WALK OFF THE BEATEN PATH

Accompany an experienced guide-interpreter on one of two walking tours. You'll travel back through three centuries of history, taking a plunge into Québec's past. Along the way, you'll have the opportunity to explore the feats of military engineering involved in building the city's defences. You'll see how European defence principles were adapted and why the walls have their particular shape. You'll also enjoy unrivalled panoramas of the city and the vicinity. Then, wind up your tour with the Esplanade powder magazine and the Fortifications of Québec Interpretation Centre.

HOURS

"Québec, Fortified City"

Departs daily from the Terrasse Dufferin boardwalk June 1 to June 24 and September 5 to October 8, at 1 p.m.

June 25 to September 3 at 10 a.m., 1:30 p.m. and 3 p.m. Length of visit: 90 minutes

"Québec, Defensive City"

Departs from the Fortifications of Québec Interpretation Centre By reservation only June 25 to September 3. Length of visit: 90 minutes

FEES Subject to change. For further details, call or consult the Website.

For one walking tour For both walking tours

Adult: \$10 Adult: \$15 Senior (65 and over): \$7.50 Senior: \$11.25 Child (6 to 16): \$5 Child: \$7.50

FORTIFIED PLACE ON DISPLAY

This National Historic Site features not one but two locations for learning everything about the fortifications: a completely restored 1815 powder magazine and, next door, a modern Interpretation Centre built directly into the rampart. Let the guide-interpreter recount the history of Québec's defensive system with the help of a scale model, plans, and images of the past. Intrigued by defence works? Come view "Sketch of a Fortified City," a virtual reconstruction.



Magnificent panoramas of the city and environs Parks Canada / E. Kedl

CARTIER-BRÉBEUF

NATIONAL HISTORIC SITE OF CANADA

ENJOY YOUR VISIT TO THE FULLEST

- Follow the bicycle path to the Old Port of Québec Interpretation Centre or the park at Montmorency Falls.
- Enjoy nature in the city! Let the park's wild ducks and aquatic plants work their charm.

SERVICES







In Québec's Lower Town, at 175 Rue de l'Espinay, 10 minutes from Old Québec.

In 1535-1536, Jacques Cartier made his second Atlantic crossing. Under harsh conditions, he and his crew overwintered on the banks of the Saint-Charles River on the site of present-day Cartier-Brébeuf National Historic Site. Later, the Jesuits settled on the same location. Relive the voyages of this famous explorer and his encounter with the St. Lawrence Iroquoians. Mingle with the missionaries who came to educate and evangelize the Aboriginal peoples in 1625.

HOURS

Daily

- ◆ May 8 to September 3 10 a.m. to 5 p.m.
- ◆ September 5 to 24 1 p.m. to 4 p.m.

ENTRANCE FEES

Subject to change. For further details, call or consult the Website.

Adult: \$4 Senior (65 and over): \$3.50 Child (6 to 16): \$2

Family: \$10




(418) 648-4038



(418) 648-4367



www.pc.gc.ca/brebeuf



Pastoral landscapes along the Saint-Charles River Parks Canada / L. Delisle

1535 – A TWO-WAY CULTURE SHOCK

In the company of a guide-interpreter, relive the tale of Jacques Cartier's voyages. Upon viewing the magnificent replica of a 16th-century merchant ship, you will admire the courage of this intrepid explorer and his crew. Come inside the Iroquoian longhouse. In the garden, cultivate an awareness of Aboriginal gardening techniques. Finally, retrace the sometimes tragic destiny of the Jesuit missionaries.

Length of visit: 1 hour

SUMMER MENU

Check our summer program for upcoming special events.

Contact us for more details.

The longhouse Parks Canada / L. Delisle



OLD PORT OF QUÉBEC

INTERPRETATION CENTRE

The guided tour Parks Canada / E. Kedl



ENJOY YOUR VISIT TO THE FULLEST

- Between Louise Basin and Pointe-à-Carcy, a historic neighbourhood full of charm and surprises waits to be discovered.
- Stroll along the narrow streets of the surrounding area, visit the antique shops, and stock up on local delicacies at the Old Port Market.

SERVICES









10 minutes from Old Québec, at 100 Quai Saint-André, near the train and bus station.

During the 19th century, shipbuilding and timber trade made the Port of Québec one of the five busiest ports in the world. Discover how this period of hustle and bustle spurred development of the city and of Canada. Stroll around this waterside neighbourhood, which stands witness to the boom times and demographic explosion that marked an important era.

HOURS

Daily

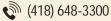
◆ May 9 to September 10 10 a.m. to 5 p.m.

ENTRANCE FEES

Subject to change. For further details, call or consult the Website.

Adult: \$4 Senior (65 and over): \$3.50 Child (6 to 16): \$2 Family: \$10







(418) 648-3678



www.pc.gc.ca/vieuxport



The Interpretation Centre Parks Canada / E. Kedl

QUÉBEC, WATERFRONT OF THE WORLD

The history of the City of Québec is inseparable from that of its port, whose fortunes have always been intertwined with the tides and currents of the St. Lawrence, the royal waterway penetrating deep into the North American interior.

Take advantage of a walking tour in the heart of the Old Port area to learn more about the feats, great and small, that have shaped the past of one of the continent's oldest harbours.

FEES

Subject to change. For further details, call or consult the Website.

Adult: \$8

Senior (65 and over): \$7.25

Child (6 to 16): \$7 Family: \$10

Length of visit: 1 hour

FOR THE WHOLE FAMILY...

A THRILLING RALLY

Hop on a wooden raft, climb up the shrouds, turn the capstan – it's all part of tracking down the largest wooden ship built in Québec.

As part of Quebec City's 400th anniversary celebrations in 2008, Parks Canada will undertake an expansion of the Old Port of Québec Interpretation Centre. Espace 400e will take over this space beginning in the fall of 2006. Parks Canada will resume normal activities in spring 2009.

12 13

SIR GEORGE-ÉTIENNE CARTIER

NATIONAL HISTORIC SITE OF CANADA

ENJOY YOUR VISIT TO THE FULLEST

- · Visit the magnificent historic buildings nearby: the Chateau Ramezay Museum, the Marguerite Bourgeoys Museum, and the Bonsecours Market.
- Discover Saint-Paul St., Jacques Cartier Square, and the area around Montréal's City Hall.

SERVICES



Located in Old Montréal at 458 Notre Dame St. East, on the corner of Berri St. Metro station: Champ-de-Mars.

Enter the upper middle-class home of Sir George-Étienne Cartier and plunge into the delightful atmosphere reigning in a sumptuous 19th-century Victorian décor set in an outstanding example of Old Montréal's architectural heritage. Get acquainted with this Father of Confederation, lawyer, and Montréal businessman, and discover the bustling era he lived in.

HOURS

- ◆ April 5 to May 21 and September 6 to December 23 Wednesday to Sunday 10 a.m. to 12 p.m. and 1 p.m. to 5 p.m.
- ◆ May 22 to September 3 Daily 10 a.m. to 6 p.m.

ENTRANCE FEES

Subject to change. For further details, call or consult the Website.

	Standard	Special Activity 1	Special Activity 2
Adult	\$4	\$6.25	\$8
Senior (65 and over)	\$3.50	\$5.50	\$7
Child (6 to 16)	\$2.50	\$4.25	\$5
Family	\$10	\$16	\$20





(514) 283-2282



(514) 283-5560



www.pc.gc.ca/cartier

Lady Cartier's feast: a taste of 19th century etiquette and bourgeois lifestyle Parks Canada / N. Raiotte

THEATRICAL RE-ENACTMENTS IN THE CARTIER HOME

Curious about political mores or etiquette during the 19th century? Don't miss the theatre performances presented every afternoon in July and August.

A MUSEUM WITH A STORY TO TELL

Listen carefully as you tour the house. You'll be given the "inside" story on George-Étienne Cartier's career and family life.

Length of visit: 1 hour

HOLIDAY WONDER

From November 15 to December 23, 2006, share in "A Victorian Christmas." Magical exhibitions and re-enactments. Enchantment guaranteed.



A theatrical re-enactment Parks Canada / N. Rajotte

THE FUR TRADE AT LACHINE

NATIONAL HISTORIC SITE OF CANADA

ENJOY YOUR VISIT TO THE FULLEST

- Explore the 14-km-long Lachine Canal multipurpose path. Bikes and in-line skates can be rented nearby.
- Visit the Visitor Service Centre at the Lachine Lock and view two exhibits on the history of the Lachine Canal.
- Enjoy any one of the many activities offered by the Pôle des Rapides tourism sector, such as cycling, visiting area museums, including the Lachine Museum, etc.
- Don't miss the nearby Outdoor Sculpture Museum in René Lévesque Park, the largest outdoor sculpture park in eastern Canada.

SERVICES









In the borough of Lachine, accessible via "Autoroute" 20 West, 20 minutes from downtown Montréal.

Visit this old stone warehouse located on the shore of Lake Saint-Louis and relive the epic days of the fur trade. In addition to the interactive exhibition, enjoy the scenic green spaces and waterfront.

HOURS

- ◆ April 10 to October 8 Daily 9:30 a.m. to 12:30 p.m. and 1 p.m. to 5 p.m.
- Subject to change. For further details, call or consult the Website.

ENTRANCE FEES

Adult: \$4 Senior (65 and over): \$3.50

Child (6 to 16): \$2 Family: \$10

◆ October 11 to November 26 Wednesday to Sunday (Except November 11) 9:30 a.m. to 12:30 p.m. and

1 p.m. to 5 p.m.




(514) 637-7433



(514) 637-5325



www.pc.gc.ca/fur



A trip back to the days of the fur trade Parks Canada / A. Kedl



A charming site along the banks of the Lachine Canal Parks Canada / A. Kedl

SPOTLIGHT ON FUR (group visit)

Several themes are explored at this former hub of the fur trade: the daily life of the voyageurs, the lively competition between the North West Company and the Hudson's Bay Company, the voque for felt hats, and more. Discover the workings of this trade. which was the driving force of Canada's economy for two centuries.

Length of visit: 1 hour

FOLLOWING THE BEAVER'S TRAIL (individual visit)

Our national emblem lets you in on all the secrets of this exhibit, which covers such themes as the voyageurs, bark canoes, felt hats, fur-bearing animals, and more. Discover the activities that accompanied the fur trade, one of the pillars of Canada's economy for two centuries.

Length of visit: 30 minutes

GUIDED ACTIVITIES ON SUMMER WEEKENDS

On weekends, from June 24 to September 3, guide-interpreters invite you to take part in interactive activities outside the museum: The Life of The Voyageurs, Legends and Songs of the Fur Trade, The Beaver Felt Hat. Join in the fun!

Contact us for details

17 16

LACHINE CANAL NATIONAL HISTORIC SITE OF CANADA

ENJOY YOUR VISIT TO THE **FULLEST**

- Explore the 14-km-long path along the canal on foot or in-line skates, or by bike. Sports equipment can be rented near the site.
- Cruise the canal and discover its five locks! Small boats can be rented on site.
- · Visit the St. Gabriel House, the Lachine Museum and many other attractions in the Pôle des Rapides tourism sector, including the Atwater Market, a hub of urban activity.
- Watch for information about guided tours of the Lachine and St. Gabriel locks, as well as the sector around the Atwater Market.
- Visit the neighbourhoods of Montréal's Southwest. areas awash with history.

SERVICES











Accessible from Montréal's Old Port, from Old Lachine and from Atwater Market.

Lazily steer your craft up or down the canal or travel along the area surrounding this imposing feat of engineering built to bypass the Lachine Rapids. Opened in 1825 and widened twice since, the canal was closed to navigation in 1970. Since May 2002, pleasure boaters have been able to return to this calm man-made waterway, thanks to a major revitalization project. Discover this unique site, the cradle of Montréal's industrialization.

HOURS

- ◆ Boating season May 14 to October 14
- ◆ Multipurpose path April 15 to October 31
- ◆ The park is open daily from sunrise to 11 p.m.

ENTRANCE FEES

Access to the site and path is free.

Nautical and interpretation activities: Fees vary according to services offered.



(514) 283-6054



(514) 496-1263



www.pc.gc.ca/canallachine





ONBOARD THE MOTOR CRUISER L'ÉCLUSIER

Sail the canal from the Atwater Market to the Peel Basin accompanied by a guideinterpreter. Discover how a lock operates. Cover the sector of the canal whose roots reach furthest into history, and view the downtown Montréal cityscape from a new angle. All in all, it's an original way to get to know the canal's past, present and future.

For further information, call (514) 846-0428 or 1 866 846-0448

HEAD FOR THE NEW VISITOR SERVICE CENTRE

The Lachine Lock has a dynamic new visitor service centre featuring: two exhibits on the history of the canal, interpretation panels showcasing the site's treasures, tourist information, lookout terraces, and a snack bar - all accessible for free. Check our hours of operation.



The Visitor Service Centre at the Lachine lock Parks Canada / A. Kedl

SAINTE-ANNE-DE-BELLEVUE **CANAL**

NATIONAL HISTORIC SITE OF CANADA

ENJOY YOUR VISIT TO THE FULLEST

- Have you worked up an appetite while visiting? Restaurants and outdoor cafés abound along the boardwalk.
- A dozen kilometres away. enjoy the many activities available at the Cap-Saint-Jacques nature park.
- · Sail Lake St. Louis.
- · Visit the St. Lawrence Valley Natural History Ecomuseum and Macdonald College's Morgan Arboretum.

SERVICES











Massing at the gates...

25 km west of Montréal via "Autoroutes" 20 or 40. The canal links Lake St. Louis and Lake of the Two Mountains.

Water - the ultimate mode of transportation! At Sainte-Anne-de-Bellevue, the canal was a major "jumping off" or transfer point not only for immigrants transiting to the interior of the country but for wood being shipped downriver. Used for commercial purposes from the time of its opening in 1843, the canal was subsequently integrated into the Montréal-Ottawa-Kingston inland waterway. Today, throngs of pleasure boaters travel up and down this corridor. Come see them parade by and discover the history of this one-of-a-kind site.

HOURS

- Boating season May 14 to October 14
- ◆ The park is open daily from May 14 to October 14.

ENTRANCE FEES

Access to the site is free. Nautical activities: Fees vary according to services offered.

(450) 447-4888

(450) 658-2428

www.pc.gc.ca/canalsteanne

LOCK AND REMAINS

See the manoeuvres of boats using the 1883 lock. Discover the remains of the first canal, opened in 1843. Stroll along the new outdoor interpretation circuit. All this and more awaits you on your visit to the canal.



Lanaudière TOURIST REGION

SIR WILFRID LAURIER

NATIONAL HISTORIC SITE OF CANADA

ENJOY YOUR VISIT TO THE FULLEST

• Take part in the cultural activities of Joliette, the region's capital. Local offerings include theatre, the Musée d'art de Joliette, and the Festival international de musique de Lanaudière.

SERVICES







Costumed interpretation

in the kitchen

Parks Canada / N. Raiotte

Monday to Friday 9 a.m. to 5 p.m.

Located in the heart of Saint-Lin-Laurentides, at the intersection of Route 158 and Route 337, approximately 50 km northeast of Montréal. Easy to access via "Autoroutes" 25 and 15.

Just who was Sir Wilfrid Laurier? Discover the life and career of this illustrious Prime Minister through an impressive collection of period objects and antique furniture. Visit a typical St. Lawrence Valley home and live in the manner of its inhabitants during the 1850s. Outside, a magnificent garden bids you to linger awhile.

HOURS

- ◆ May 8 to June 16
- ◆ June 17 to September 3 Daily 10 a.m. to 6 p.m.

ENTRANCE FEES

Subject to change. For further details, call or consult the Website.

Adult or student: \$4 Senior (65 and over): \$3.50 Child (6 to 16): \$2 Family: \$10



(450) 439-3702



(450) 439-5721



www.pc.gc.ca/laurier



All summer long you can take advantage of personalized visits to the historic house. No appointment needed.

On Saturday and Sunday afternoons in July and August, attend costumed interpretation activities that showcase the traditional lifestyle of the mid-19th century.





CARILLON CANAL

NATIONAL HISTORIC SITE OF CANADA



CARILLON BARRACKS

NATIONAL HISTORIC SITE OF CANADA

In Saint-André-d'Argenteuil, 85 km from Montréal via Route 344 West, along the shore of the Ottawa River.

Located on the water's edge, this old military barracks was

converted into a regional museum by the Historical Society

of the County of Argenteuil. Explore the area's past through

a vast collection of artefacts, tools, clothing, furniture and

ENJOY YOUR VISIT TO THE FULLEST


- · Visit the Argenteuil Regional Museum.
- Make many interesting discoveries at the Interpretation Centre of the hydroelectric power station, located next to the lock.
- Take the ferry that links Saint-André-d'Argenteuil to Pointe-Fortune on the south shore of the Ottawa River.

SERVICES









In Saint-André-d'Argenteuil, 85 km from Montréal via Route 344 West.

Can you imagine a boat negotiating a drop of 24 metres in water level in only 40 minutes? Come to the lock on the Carillon Canal to witness this impressive manoeuvre. Combined with a hydroelectric power station, the lock is part of a network of canals linking Montréal to Kingston by water. Its "guillotine" gate weighing 182 tonnes is unique in North America. Make sure you're on hand to see it lift or drop!

HOURS

- ◆ Boating Season May 14 to October 14
- ◆ The park is open year-round 8 a.m. to 8 p.m.

ENTRANCE FEES

Subject to change. For further details, call or consult the Website.

\$4 per vehicule Pedestrian, cyclist

and motocyclist: Adult: \$1.50

Senior (65 and over): \$1.25

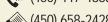
Child (6 to 16): \$1 Family: \$4

Nautical activities:

Fees vary according to services offered

(450) 447-4888

(450) 658-2428



www.pc.gc.ca/canalcarillon

THE COLLECTOR'S HOUSE

Visit the new exhibit on the history of the canal inside the fee collector's home. Nearby, discover the remains of the first two canal systems. Stroll along the new outdoor interpretation circuit.

The lock's "guillotine" gate Parks Canada / J. Mercier

ENJOY YOUR VISIT TO THE FULLEST

- · Only five minutes' walk away, take a look inside the Carillon Canal Collector's House and watch the lock's "quillotine" gate open and shut.
- Accompanied by guides, visit the Carillon hydroelectric power station.

SERVICES







HOURS ENTRANCE FEES

◆ Mid-May to mid-October Tuesday to Sunday 10:30 a.m. to 5 p.m.

archives, each with a story to tell.

◆ Mid-December to mid-March By reservation

Subject to change. For further details, call or consult the Website.

Adult: \$3 Senior (65 and over): \$2.50 Child (7 to 12): \$2.50 Family: \$10



(450) 537-3861



(450) 537-1983



www.pc.gc.ca/canalcarillon



The barracks .l Lesk

RECOUNTING A COUNTY

Inside this Georgian commissary and barracks built circa 1836, become acquainted with the history of the County of Argenteuil. Visit the permanent exhibitions in various rooms throughout barracks.

Abitibi-**Témiscamingue** TOURIST REGION

FORT TÉMISCAMINGUE

NATIONAL HISTORIC SITE OF CANADA

ENJOY YOUR VISIT TO THE FULLEST

Témiscamingue is...

- relaxing adventure only minutes from the site - hiking and cycling trails, golf courses, wildlife observation in the Laperrière marsh, campgrounds and restaurants, canoe and pedal-boat rentals, and country roads to explore.
- Mémoires des Chemins d'eau, a heritage itinerary of seven sites that bring to life various aspects marking the history of the Témiscamingue region and Ouebec.
- a whole array of special events and festivals on weekends: the Truck Rodeo in August, the Western Festival in mid-August and the Foire Gourmande (a food fair) at the end of August.

SERVICES











On the shores of Lake Temiscaming, 6 km from Ville-Marie via Route 101.

At Fort-Témiscaminque-Obadjiwan you will find beauty and tranquillity, just a few hours away from major urban centres. Testimony to the age-old presence of the Algonquins in the Témiscamingue region, the fort also bears witness to the continuous rivalry between the French and English in the 17th and 18th centuries as they struggled for control of the lucrative fur trade, which played such a pivotal role in the development of Canada as a nation. Come and enjoy a cultural experience as big as all outdoors - and just as beautiful.

HOURS

Daily

- ◆ June 5 to 23 and August 21 to September 4 9 a.m. to 5 p.m.
- ◆ June 24 to August 20 9:30 a.m. to 5:30 p.m.

ENTRANCE FEES

Subject to change. For further details, call or consult the Website.

Adult: \$5 Senior (65 and over): \$4.25 Child (6 to 16): \$3 Family: \$12

Group rates available (10 people or more)



(819) 629-3222



(819) 629-2977



www.pc.gc.ca/ forttemiscamingue

Examining a birchbark canoe Parks Canada / M. Rannou

TRACKING THE PAST

"Obadjiwan," an interactive exhibition in the interpretation centre, evokes the presence of the Aboriginal people, the French and the English as it recounts the rivalry between the Hudson's Bay Company and the Northwest Company for the monopoly on the fur trade. Take part in guided activities – learn about daily life and the relation between hats and furs in "Discoveries by the Trunkload," and probe the mysteries of archaeology in "Buried Secrets." View our theme-based audiovisual presentations.

Outside, you can help local craftspeople make birchmark objects or weave baskets according to traditional Aboriginal methods. Meet characters from the period and follow in the footsteps of those who once lived at the trading post. Their difficult way of life will be vividly recreated through evocative dramatizations. You can also spend some time on hallowed ground, where three cemeteries bear witness to the respect inspired by this site since time immemorial.

NATURE. RELAXATION AND CELEBRATION

Enjoy a welcome change of scenery. Linger by the shores of majestic Lake Temiscaming and enjoy its granite headlands and inviting beach. Stroll down the Chemin des Ancêtres, and observe the flora and fauna along your way until reaching the spellbinding *Enchanted Forest*.

Join in our special events: National Aboriginal Day on June 21; Canada Day on July 1 and various theme-based activities.

The chief of the trading post Parks Canada / R. Gaudet



Outaouais TOURIST REGION

MANOIR PAPINEAU

NATIONAL HISTORIC SITE OF CANADA

ENJOY YOUR VISIT TO THE FULLEST

- In the vicinity of the manoir, plan a stop at the Montebello train station (which also serves as a tourist information bureau) to find out about the attractions in La Petite-Nation and the village of Montebello.
- See native animals in their natural environment at Omega Park, a unique wildlife site just 3 km from the manoir on Highway 323 North. The park is designed to be visited by car and is open yearround.
- Learn about the everyday life of the first settlers in the area at the Musée des Pionniers in Saint-André-Avellin (21 km north).
- · 12 km west, visit the Plaisance Heritage Interpretation Centre, which presents the history of the three villages that shaped the area. Continue on to Plaisance Falls, on the bank of the Petite-Nation River.

SERVICES







Setting off on a guided tour of the manoir Parcs Canada / L. Savard

In Montebello, 140 km from Montréal via Route 148 West, or 80 km from Ottawa via Route 148 East. Access and parking via the Montebello Station, Route 148, a 10-minute walk away.

This magnificent seigneurial manoir overlooking the Ottawa River was built in 1850 by Louis-Joseph Papineau, politician and seigneur of La Petite-Nation. Tour the manor, grounds and outbuildings. The entire site reflects the tastes and personality of this man, who distinguished himself in the political forefront, but then left public life to devote time to his family and the development of his seigneury.

HOURS

Subject to change

- ◆ May 13 to June 18 and August 28 to October 8 Wednesday to Sunday 10 a.m. to 5 p.m.
- ◆ June 19 to August 27 Daily 10 a.m. to 5 p.m.

ENTRANCE FEES

Subject to change. For further details, call or consult the Website.

Adult: \$7 Senior (65 and over): \$5.25 Child (6 to 16): \$3.50 Family: \$17.50



(819) 423-6965



(819) 423-6455



www.pc.gc.ca/papineau



EXPLORING THE MANOIR

A guided tour is the best way to fully appreciate the magnificence of the manoir's architecture and furnishings, as well as the refined tastes of its illustrious owner. Guide-interpreters will show you around the piano nobile, the elegant main floor laid out in a series of connecting rooms. It was there that members of the Papineau family had both their private guarters and salons for receiving visitors. Restored by Parks Canada, the manor house was refurnished with original pieces once belonging to the Papineau family. You will be enchanted by the culture and refinement of this unique example of a seigneurial estate

Length of visit: 45 minutes

SELF-GUIDED TOUR OF THE ESTATE

A walk in the wooded park offers an opportunity to discover part of the estate laid out by Louis-Joseph Papineau and his descendents. The granary houses an exhibition on the history of La Petite-Nation. Stop at the ground floor of the library tower for a view of Louis-Joseph Papineau's seigneurial office. You can also follow the manor lane and reach the Papineau family's funeral chapel.



The façade's past and present side by side Parks Canada / Old photo: C. Barbara Joy

Montérégie TOURIST REGION

BATTLE OF THE CHÂTEAUGUAY

NATIONAL HISTORIC SITE OF CANADA

ENJOY YOUR VISIT TO THE FULLEST

- Enjoy the enchanting countryside surrounding the site; have a picnic, go for a ride on a bike or in a canoe, admire the beauties of the Châteauguay River, which has stood witness to many episodes in the region's rich history.
- Take the Circuit du Paysan, an itinerary of cultural, natural, and farm tourism discoveries in the little-known area called the Haut-Saint-Laurent.
- In Saint-Anicet, plunge into the heart of pre-Columbian Iroquois life. The Droulers/ Tsiionhiakwatha archaeological site constitutes the largest reconstructed Iroquoian village in Quebec.
- Are you a nature-lover? Then come visit the Lac Saint-François National Wildlife Area at the end of Route 138 in the Municipality of Dundee. On site, quided tours are offered and Rabaska canoes can be rented.

SERVICES









In Howick, 55 km southwest of Montréal via Route 138.

On October 26, 1813, a corps of 300 Canadian militiamen stopped an invading American army of over 5700 men from marching on Montréal. The interpretation centre, standing on the actual battlefield located on the banks of the Châteauguay River, presents the heroes of this remarkable feat of arms in the War of 1812 and recounts their many turns of fortune. Numerous exhibitions and thematic presentations enable you to discover one of the most illustrious episodes in the military history of Canada.

HOURS

- ◆ May 13 to August 27 Wednesday to Sunday 10 a.m. to 5 p.m.
- ◆ August 28 to October 8 Saturday and Sunday 10 a.m. to 5 p.m.

ENTRANCE FEES

Subject to change. For further details, call or consult the Website.

Adult: \$4 Senior (65 and over): \$3.50 Child (6 to 16): \$2 Family: \$10



(450) 829-2003



(450) 829-3325



www.pc.gc.ca/ chateauguay

INTERPRETATION CENTRE

Visit the interpretation centre's many rooms, including the vast entrance hall, the amphitheatre, used to screen the film The Battle of the Châteauguay, the chess and war room and the museum. Consult the genealogy modules and view numerous original artifacts, some of which come from the collection of Charles-Michel de Salaberry.

A PLACE OF REMEMBRANCE

From the indoor lookout, you can see the 1895 commemorative obelisk and the full sweep of the field of honour. A guide-interpreter will reenact the battle with the aid of a scale model, giving an hour-by-hour account of troop deployment and the strategies used on October 26, 1813.

THE MEN WHO FOUGHT AT CHÂTEAUGUAY

From Lieutenant Colonel Charles-Michel de Salaberry to militiaman Étienne Martineau. become acquainted with the handful of men who managed to defeat the American forces and save Lower Canada. A feature presentation is given of their living conditions and daily activities, compared to today's.

> The museum's audio tracks offer a wealth of discoveries Parks Canada / N. Rajotte





COTEAU-DU-LAC

NATIONAL HISTORIC SITE OF CANADA

ENJOY YOUR VISIT TO THE FULLEST

- The Suroît tourist region has many treasures to discover: camping, summer theatre, beaches, golf, museums, lodging, etc.
- Enjoy the shaded rest area. The setting is rural, the scenery, pastoral!
- Cycle along the Soulanges Canal – 37 km of lush green scenery!

SERVICES







60 km from Montréal via "Autoroute" 20 West, Exit 17. Near Vallevfield.

Coteau-du-Lac National Historic Site is a reminder of the strategic importance of the canals built along the St. Lawrence River in the 18th and 19th centuries. The site focuses on the role played by this waterway in the development of Canada's transportation and communication networks. Discover the remains of Canada's first lock canal. authentic vestiges of an early-19th-century British fortification and a replica of the octagonal blockhouse with its unusual architecture.

HOURS

- ◆ May 13 to June 20 Wednesday to Sunday 10 a.m. to 5 p.m.
- ◆ June 21 to August 27 Daily 10 a.m. to 5 p.m.
- ◆ August 28 to October 8 Saturday and Sunday 10 a.m. to 5 p.m.

ENTRANCE FEES

Subject to change. For further details, call or consult the Website.

Adult: \$4 Senior (65 and over): \$3.50 Child (6 to 16): \$2 Family: \$10



(450) 763-5631



(450) 763-1654



www.pc.gc.ca/coteau



A personalized presentation of the scale model of the Coteau-du-Lac complex in 1820 Parks Canada / N. Rajotte

RECEPTION AND INTERPRETATION CENTRE

The reception and interpretation centre provides an introduction to the history of the site. A guide-interpreter will tell you about turning points in the site's development using navigational charts, a model of Fort Coteau-du-Lac and original artifacts, some of which are among the oldest ever found in the St. Lawrence Valley.

THE ARCHAEOLOGICAL GARDEN

Large-scale archaeological excavations undertaken on the site uncovered the remains of the first lock canal in Canada as well as vestiges of some twenty buildings. These archaeological treasures can be viewed at different points along the walkway. Marked off by interpretative panels, this pathway takes you on a trip through time from the earliest presence of the Aboriginal people to the peak of British military activity in 1820.

THE OCTAGONAL BLOCKHOUSE

Visit this replica of the original blockhouse, a unique building constructed in 1814, and learn about the strategic importance of Coteau-du-Lac's fortified canal. The blockhouse is also an ideal vantage point for enjoying the natural beauty of the surrounding landscape. A thematic exhibition on two floors presents the history of this building as well as its various uses and principal architectural features.

Always available. Each of these activities lasts 25 minutes.



The octagonal blockhouse Parks Canada / J. Audet





FORT LENNOX

NATIONAL HISTORIC SITE OF CANADA

ENJOY YOUR VISIT TO THE **FULLEST**

- · Fortifications, museums you name it: historic sites abound in the heart of the Valley of Forts. Explore the Richelieu River valley and vicinity!
- · Visit one of the many farm tourism businesses in the region. The local menu of attractions includes: vineyards, orchards, cheese makers, berry picking (in season), and more.
- · Cruises available between Saint-Jean-sur-Richelieu and Fort Lennox.

SERVICES









In Saint-Paul-de-l'Île-aux-Noix, 50 minutes from Montréal via "Autoroute" 15 or Route 223.

A witness to great events in history, Île aux Noix is also home to an authentic British fortification. This unique site is accessible only by water. Take the ferry and begin at once to immerse yourself in the spirit of the site. Admire the exceptionally well-preserved, authentic buildings and defensive works that occupy the landscape. You're sure to be enchanted.

HOURS

- ◆ May 13 to June 23 Daily 10 a.m. to 5 p.m. (until 6 p.m. on weekends)
- ◆ June 24 to September 4 Daily 10 a.m. to 6 p.m.
- ◆ September 5 to October 8 Saturday and Sunday 10 a.m. to 6 p.m. weekdays By reservation/groups only

◆ Monday October 9 Thanksgiving day 10 a.m. to 6 p.m.

ENTRANCE FEES

Including the ferry

Subject to change. For further details, call or consult the Website.

Adult: \$7.25 Senior (65 and over): \$6 Child (6 to 16): \$3.50 Family: \$18

(450) 291-5700

(450) 291-4389

Pleasure boater: \$4



A bird's-eye view of Fort Lennox Parks Canada / N. Rajotte

GARRISON MEMORIES

Accompany experienced guides into the fascinating universe of soldiers and their families. Be it a barracks, powder magazine, guard house or prison, each place faithfully recreates a setting typical of its era.

Available every hour. Length of visit: 1 hour.

This year, on Saturday and Sunday afternoons of July and August, relive an eventful day in the life of a 19th century garrison, with a brand new animation.

ENGINEERS AND OFFICERS

On the island, visit two exhibits devoted to famous witnesses of the colonial era: the Royal Engineers, who designed this imposing fortification, and the officers of the British Army, who lived here.

No tour of the fort is complete without a break for lunch in the sprawling picnic area!



Everyday life of soldier Parks Canada / N. Rajotte



Montérégie **TOURIST REGION**

FORT CHAMBLY

NATIONAL HISTORIC SITE OF CANADA

ENJOY YOUR VISIT TO THE FULLEST

- · Picnic in this magnificent park located by the river's edge. Here, pastoral scenery goes hand in hand with relaxation!
- Take a stroll along Old Chambly's heritage circuit. Along the way, you'll see homes dating back to the town's origins in the 19th century.
- · Eager to get moving? The Chambly Canal multiuse path is located nearby. Take a look at the manually operated locks on your way through.

SERVICES









In Chambly, 35 km south of Montréal via "Autoroute" 30, Exit 115, or via "Autoroute" 10, Exit 22.

Located at the foot of the rapids of the Richelieu River, Fort Chambly revives key moments of New France between 1665 and 1760. You will discover the everyday life of soldiers posted to garrison duty and the living conditions of the habitants of the seigniory of Chambly. Moreover, you will be captivated by the majestic beauty of this authentic remains of the French presence in North America.

HOURS

- ◆ April 1 to May 19 and September 6 to October 29 Wednesday to Sunday 10 a.m. to 5 p.m.
- ◆ May 20 to September 4 Daily 10 a.m. to 5 p.m. (until 6 p.m. from June 24 to September 4)

ENTRANCE FEES

Subject to change. For further details, call or consult the Website.

Adult: \$5.75 Senior (65 and over): \$5 Child (6 to 16): \$3 Family: \$14.50



(450) 658-1585



(450) 658-7216



www.pc.gc.ca/fortchambly



A mighty fort rises on the shore of the Richelieu River Parks Canada / N. Rajotte

MILITARY SECRETS

Would you like to know more about the uniform of a French soldier, the basics of archaeology, or the military architecture of Fort Chambly? From June to September, participate in the daily activities offered by our dynamic guide-interpreters.

Every weekend from the end of June until the end of August, watch a soldier from the Carignan-Salières regiment demonstrate black powder musket-firing.

FORT CHAMBLY PUTS ON ITS SUNDAY BEST

Every Sunday in July and August, craftspeople, soldiers and period characters recreate the atmosphere of New France. Fort Chambly dons its Sunday best to bring the 18th century to life.





Montérégie TOURIST REGION

CHAMBLY CANAL

NATIONAL HISTORIC SITE OF CANADA

Montérégie TOURIST REGION

SAINT-OURS CANAL

NATIONAL HISTORIC SITE OF CANADA

ENJOY YOUR VISIT TO THE FULLEST

- Take advantage of your tour through the region to visit Fort Chambly.
- Whether you're a connoisseur or simply someone who appreciates good food, you shouldn't miss the orchards and cider house in Rougemont.
- · Indulge in a cruise on the upper Richelieu River, starting from Saint-Jeansur-Richelieu.

SERVICES









Furthering the march of

progress, one crank-turn at a time! Parks Canada / J. Mercier



Twenty kilometres in length, the Chambly Canal played an important role in the history of the forest products industry and in the development of trade between Canada and the United States. Admire the stepped locks and handoperated cranks, as well as the rotating, rolling, and draw bridges. The Chambly Canal was opened to commercial navigation in 1843. When today's pleasure craft make their way along the Richelieu, their captains enjoy access to an extensive network of navigable waterways.

HOURS

- Boating season May 14 to October 14
- ◆ The multipurpose path is open for use from May 1 to October 31.
- ◆ The park is open daily.

ENTRANCE FEES

Subject to change. For further details, call or consult the Website.

Access to the site and path is free. Parking: \$4

Nautical activities: Fees vary according to the services offered.



(450) 447-4888



(450) 658-2428



www.pc.gc.ca/ canalchambly

TALK ABOUT SOME SLICK MANOEUVRING!

From alongside the canal, watch the lockmasters as they work the locks the oldfashioned way. On foot or by bicycle, explore the 20-km multipurpose path, and then stop in at the information pavilion, where the history of canal workers is told.

ENJOY YOUR VISIT TO THE FULLEST

- · Along the picturesque Chemin des Patriotes, about 10 km from the canal, stop off in Saint-Denis for a visit at the Maison Nationale des Patriotes, a museum commemorating the 1837 rebellion in Lower Canada.
- · 20 kilometres north of the site, stop and see Old Sorel or visit the Sorel Islands by boat.
- To enhance your trip through this region, stop off at our seasonal tourist information office. It's located in the Saint-Ours Canal's superintendent's house.

SERVICES









In Saint-Ours, 70 km from Montréal via "Autoroute" 30 East, or 20 km from Sorel via Route 133.

Ships and boats seeking to travel from the St. Lawrence up the Richelieu River to Lake Champlain and on down the Hudson River, must rely on an entire network of canals. One such work is the Saint-Ours Canal, which forged a link between Montréal and New York. The Saint-Ours dam raises the water level high enough to make the Richelieu navigable as far as Chambly. Saint-Ours is also home to the one-of-a-kind Vianney-Legendre fish ladder, which allows fish to swim upriver and spawn. This structure stems from an endangered species protection plan and serves to maintain biodiversity in the Richelieu River.

HOURS

- ◆ Boating season May 14 to October 14
- ◆ The park is open daily, Mav 14 to October 14.

Lockmaster at work

Parks Canada / J. Mercier

ENTRANCE FEES

Subject to change. For further details, call or consult the Website.

Adult: \$3 Senior (65 and over): \$2.50 Child (6 to 16): \$1.50 Family: \$7.50

Nautical activities:

Fees vary according to the services offered



(450) 447-4888



(450) 658-2428



www.pc.gc.ca/ canalstours

THE SUPERINTENDENT'S HOUSE

At the Superintendent's House, learn about the phases of canal building along the Richelieu. On Darvard Island, enjoy an informative walk along its trails, then break into the picnic basket for a memorable lunch!



Eastern **Townships** TOURIST REGION

LOUIS S. ST. LAURENT NATIONAL HISTORIC SITE OF CANADA

ENJOY YOUR VISIT TO THE **FULLEST**

- · In any season of the year, each of the six cultural photo tours of the Coaticook region provides an enchanting day of discovery of the region's cultural and natural attractions: www. circuitsphotocoaticook.org
- In Compton, enjoy an enriching educational visit to the dairy cow interpretation centre, called the "Centre d'interprétation de la vache laitière," and its cottage creamery next door.
- 10 km away, at Coaticook Gorge Park, cross the longest suspension bridge in the world and enjoy one of the many outdoor activities available on site.
- At the Capelton Mines in North Hatley, located 15 km away, descend below the surface of the Earth into the heart of a former copper mine dug by pick and shovel.

SERVICES









In Compton, 170 km from Montréal via "Autoroute" 10 East, or 20 km from Sherbrooke via Route 147 South.

How well are you acquainted with Louis S. St-Laurent? For starters, this former Prime Minister of Canada was born in Compton. Come visit his childhood home and stop in at his father's general store; here, you will also discover what rural life was like at the turn of the 20th century. Don't miss the impressive multimedia exhibit that tells the story of Louis S. St. Laurent's legal and political careers. An exceptional heritage experience in store for you!

HOURS

Daily

- ◆ May 13 to August 27 10 a.m. to 5 p.m.
- ◆ August 28 to September 24 10 a.m. to 12 p.m. and 1 p.m. to 5 p.m.
- ◆ September 25 to October 9 weekends 10 a.m. to 12 p.m. and 1 p.m. to 5 p.m.

ENTRANCE FEES

Subject to change. For further details, call or consult the Website.

Adult: \$4 Senior (65 and over): \$3.50 Child (6 to 16): \$2 Family: \$10



(819) 835-5448



(819) 835-9101



www.pc.gc.ca/st-laurent



GARDEN-SIDE GATHERINGS

Sundays, around back in the magnificent garden, a hundred and one activities take place under the marquee. The Companions of the Louis S. St. Laurent National Historic Site join the interpretation team to offer concerts, shows, and talks. The country setting makes this spot ideal for picnicking.

Additional fees may be charged for particular activities.

A MOUTH-WATERING TOUR!

During the Weekend with a Country Flavour, you can set out on a tour of the producers and processors of regional food specialties. During your gastronomic gallivanting, you'll sample such delicacies as a blackcurrant aperitif, trout and caviar mousse, confit of milk-fed suckling pig from Milby, duck breast, farm cheeses, and a variety of apple desserts. Fill up your basket with purchases and share this culinary experience with family and friends back home!

August 5 and 6



A stop in at the J.M.B. St-Laurent General Store Parks Canada / N. Raiotte

Come meet Miss Émilienne in the kitchen Parks Canada / N. Rajotte

Chaudière-**Appalaches** TOURIST REGION

LÉVIS FORTS

NATIONAL HISTORIC SITE OF CANADA

ENJOY YOUR VISIT TO THE **FULLEST**

- · Visit the fort No.1 multimedia exhibition.
- Stop at the nearby Parc de la Paix to picnic while admiring an authentic CF-101 Voodoo plane.
- 4 km away, visit the house of Alphonse Desjardins, founder of the first credit union in America.
- · Berth at A.C. Davie Shipyard National Historic Site of Canada, to learn more about Lévis proud maritime past.
- · Drive along La Route des Deux Vallées, a popular regional tourist route.
- · In Old Lévis, why not enjoy some Europeanstyle ice cream or other refined treats of our attractive boutiques? That's what summer and good life are all about!

SERVICES









Little trooper heading out on a foray of discovery Parks Canada / N. Boisvert

On Chemin du Gouvernement in Lévis, 20 km from Québec via "Autoroute" 20 East (Exit 327), or 4 km from the Québec-Lévis ferry.

Built on the south shore of the Saint Lawrence River by the British, between 1865 and 1872, Levis forts were to protect Quebec City from an American invasion following the Civil War. Last in a series of three detached forts and beautifully restored by Parks Canada, Fort-No.1 inspires admiration as one of the last brilliant British military operations on Canadian soil. Come in! This fortification certainly has a lot of surprises in store!

HOURS

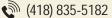
- ◆ May 8 to August 27 Daily 10 a.m. to 5 p.m.
- ◆ August 28 to September 24 Saturday and Sunday 1 p.m. to 4 p.m.

ENTRANCE FEES

Subject to change. For further details, call us or consult the Website.

Adult: \$4 Senior (65 and over): \$3.50 Child (6 to 16): \$2 Family: \$10







(418) 835-5443



www.pc.gc.ca/levis



THEME BY TWILIGHT

Featuring the music of the Royal 22nd Regiment, an event not to be missed on Saturday August 19th at 6 p.m.

Free admission

SPOTLIGHT ON THE FORT


In the pleasant company of an interpreter, slowly walk through a casemate, a powder magazine, vaulted caponiers, tunnels and even a shooting gallery...What an exciting way to get in touch with Levis forts history! Children under 10 even get to dress up as a soldier for the visit.

Duration: 1 hour

HIDDEN TREASURES!

Here's another way to get around Fort no.1 exhibition: a rally! For old and young alike, this activity can be enjoyed by families and friends.

Duration: 30 minutes



Fort No. 1 Parks Canada / N. Dupuis

Chaudière-**Appalaches** TOURIST REGION

GROSSE ÎLE AND THE IRISH MEMORIAL

NATIONAL HISTORIC SITE OF CANADA

ENJOY YOUR VISIT TO THE FULLEST

- · Picnic and relax in one of the managed areas of the site.
- While out walking one of the trails, enjoy an impressive view of the St. Lawrence.
- In the Côte-du-Sud tourist region, follow the Vélo-Route des Migrations bicycle path, which hugs the shore of the St. Lawrence.
- Visit the attractions of the Montmagny-L'Islet area: Isle aux Grues, the Étienne-Pascal Taché home, the Accordion Museum, the Centre des Migrations (a snow goose interpretation centre), and the Musée Maritime of Ouebec (a museum devoted to ships on the St. Lawrence).

SERVICES









Offshore from Montmagny, 70 km from Québec via "Autoroute" 20 East.

Bathed by the waters of the St. Lawrence, Grosse Île dominates the Isle aux Grues archipelago. As guarantine station for the port of Québec, the island was the principal point of entry for immigrants to Canada until World War I. Grosse Île was witness to scenes of both unspeakable suffering and exceptional dedication. More than 7,000 people are buried here, most of them victims of the typhus epidemic of 1847. Relive the troubling experience of the people who set sail in hopes of a better future and of those who capably provided care and comfort for them.

HOURS

◆ May 15 to October 16 Daily

ENTRANCE FEES

Subject to change. For further details, call or consult the Website.

The entrance fees to the site include the fee charged by the boat owners. The total price for an adult varies between \$40 and \$60, plus tax, depending on your point of boarding. Special fees for groups.

Grosse-Île Parks Canada / N. Boisvert



(418) 234-8841










A TOUR OF THE ISLAND

Like the immigrants who came here before you, begin your tour by entering the disinfection building. Next, visit the multimedia exhibit that narrates the history of the site. Set out on one of the maintained trails to see the Celtic cross. the western cemetery, and the Memorial. Take the trolley to the centre of the island, where the station's employees once lived. The tour continues on to the eastern end of the site in what is known as the hospital sector. The Lazaretto, the oldest building on Grosse Île, is located in this area, and bears witness to the tragic events of 1847.

Length of visit: varies depending on the package.

A stroll in the west sector Parks Canada / E. Kedl









Bas-Saint-Laurent TOURIST REGION

POINTE-AU-PÈRE LIGHTHOUSE

NATIONAL HISTORIC SITE OF CANADA

Gaspésie TOURIST REGION

FORILLON NATIONAL PARK OF CANADA

via Route 132.

ENJOY YOUR VISIT TO THE FULLEST

- · Visit the Empress of Ireland pavilion and relive this maritime tragedy through a 3D presentation and an important collection of artefacts recovered from the Empress of Ireland.
- Explore the Pointe-au-Père National Wildlife Area. located 5 minutes from the lighthouse
- · Visit the city of Rimouski and its numerous attractions, including the Musée régional de Rimouski and the Maison Lamontagne.
- Explore Quebec's Parc national du Bic, located 30 minutes away.
- · Visit Saint-Narcisse and see the Canyon des Portes de l'Enfer, or "Hell's Gate"
- Enjoy a peaceful seaside stroll in Sainte-Luce.

SERVICES









In Pointe-au-Père, 300 km from Québec via "Autoroute 20", Exit 621, or Route 132 East.

One of the tallest lighthouses in Canada, Pointe-au-Père was also one of the country's most important navigational aid centres. A piloting station was operated on this location from 1905 to 1959. It was in these waters, on May 29. 1914, that the Empress of Ireland collided with another ship and sank. Pointe-au-Père played an important "eyewitness" role in this tragedy.

HOURS

Daily

- ◆ June 10 to August 31 9 a.m. to 6 p.m.
- ◆ September 1 to October 9 (418) 721-0815 9 a.m. to 5 p.m.

ENTRANCE FEES

Consult the Website or call for details of entrance fees.



(418) 724-6214





www.pc.gc.ca/lhn-nhs/ qc/pointaupere/index_ e.asp

www.museedelamer. qc.ca

info@museedelamer. qc.ca

HISTORY OF THE LIGHTHOUSE

Accompanied by a guideinterpreter, climb the steps of this unusual structure and gaze out over the St. Lawrence. Explore the exhibits in the lighthouse keeper's home and the foghorn shelter

ENJOY YOUR VISIT TO THE FULLEST

- · Consult the Visitor Guide published by Forillon National Park. Information: 1 888 773-8888 or via the Park's Website.
- · Chat with the staff at the Penouille and L'Anse-au-Griffon visitor centres. They'll help you plan your stay and choose the activities best suited to your interests.
- Take part in the numerous interpretation activities and discover the rich heritage of a unique natural and cultural environment.
- · Bring your binoculars, camera, and hiking shoes and thrill to nature's spectacular grandeur at Forillon.

SERVICES









AP = P =

in the pleasures of the Gaspé's version of paradise.

At the extreme northeast tip of the Gaspé peninsula, 700 km

from Québec and 350 km from the New Brunswick border

A LAND AWASH IN BEAUTY, A FISHING

Forillon offers visitors a truly impressive range of land-

scapes: sheer cliffs plunging into the sea, pebble beaches

lining little coves, and a backdrop of mountains, plains, and

water. These landscapes are home to hundreds of species.

Here you can observe everything from black bears to

moose and from fabulous marine mammals to incredible

colonies of seabirds. To this sea of beauty is added the

human history of Grande-Grave heritage site - the story of

the fishermen and merchants who inhabited Forillon at the

turn of the 20th century. Whatever the season, come share

VILLAGE STEEPED IN HISTORY

◆ All year for recreational activities

HOURS

◆ June 4 to October 14 for visitor and interpretation services



Harbour seals Parks Canada / J. Audet

FEES

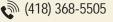
Subject to change. For further details, call or consult the Website.

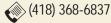
Park access: \$2.50 to \$7/person/day

Camping Fees:

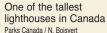
From \$23 to \$25 Reduced rates off season.

Special fees for families and groups. Fees applicable for certain other activities (sea kayaking, boat cruises swimming pool, bike rentals...).









MAIN ATTRACTIONS AT FORILLON

CAMPING

Camping at Forillon is a decidedly popular activity. A total of 367 sites, with and without electricity, are available at the park's three campgrounds.

Reservations recommended 1 877 737-3783 or www.pccamping.ca

Please note: 50% of the sites are offered to campers who do not have reservations. First come, first served!

HIKES

The ideal way to discover Forillon is to take one of the nine trails crisscrossing the park. At the summit of Mt. Saint-Alban, at 283 metres in altitude, gaze out over breathtaking mountain and ocean vistas. Follow the Les Graves trail to where the Appalachians meet the sea. Explore the International Appalachian Trail (IAT), which traverses the park from west to east on an approximate distance of 50 km.

NAUTICAL ACTIVITIES

From aboard a small cruise ship, admire the beauty of the park coastline, with its sheer cliffs, birds, seals, and whales. Hoist anchor and sail away to memorable moments spent in the company of experienced guides.

Go sea kayaking at sunset! This activity is offered with or without a guide. Rentals are available on location. Ask for details about safety regulations.

THE INTERPRETATION CENTRE

To get a preview of the park's treasures, a stop at the interpretation centre is a must. There, in addition to a projection room, you'll be treated to large aquariums showcasing the park's underwater inhabitants.



Mountains meeting the sea Parks Canada / N. Boisvert

INTERPRETATION ACTIVITIES

At Forillon, several educational activities have been designed to amuse and captivate our family visitors. One of the most popular is "The Underwater World at Grande-Grave." With the pebble beach serving as an impromptu classroom, you'll uncover several secrets of underwater life.

Elsewhere in the park, learning activities abound! Get to the bottom of the secret life of tidal pools. Penetrate the mysteries of Penouille. Discover the many birds and marine mammals. And, at Cap Gaspé, you'll be in for a walking experience: all you need to do is to follow the trail out to "land's end!"

THE GRANDE-GRAVE HERITAGE SITE

Step into the past at Grande-Grave. With its display of early-20th-century objects, Hyman & Sons General Store recreates the era when the fishing companies controlled the local economy and workers' lives. At Anse-Blanchette, the life and times of a typical family has been reproduced. Guide-interpreters explain the customs of yore.

Offer your services as a "half-share" on board a cod-fishing boat. Let yourself be carried away by the rhythms and melodies of the past, or listen to storytellers spin their tales on the church steps.

Anse-Blanchette
Parks Canada / M.-C. Queenton



A fishin' we will go Parks Canada / M.-C. Queenton



Gaspésie TOURIST REGION

BATTLE OF THE RESTIGOUCHE

NATIONAL HISTORIC SITE OF CANADA

Duplessis TOURIST REGION

MINGAN ARCHIPELAGO

NATIONAL PARK RESERVE OF CANADA

ENJOY YOUR VISIT TO THE FULLEST

- In Pointe-à-la-Croix, take the bird-watching trail along the marsh of the Restigouche River.
- Examine fossils dating back 370 million years at Quebec's Parc national de Miguasha, a UNESCO World Heritage Site, only 30 minutes away!

SERVICES





Parks Canada / M. Goudreau







A vestige of Le Machault on display

At Pointe-à-la-Croix, located near the Listuguj Mi'gmaq reserve, 550 km from Québec and 7 km from the New Brunswick border.

The year is 1760. In the spring following the Battle of the Plains of Abraham, the French and English are embroiled in a naval confrontation on the Restigouche River. During this culminating battle of the Seven Years' War, the two countries duel for ultimate supremacy in North America. Relive the history of this naval battle!

HOURS

◆ June 4 to October 9 Daily 9 a.m. to 5 p.m.



(418) 788-5676



(418) 788-5895



ENTRANCE FEES

Subject to change. For further details, call or consult the Website.

Adult: \$4 Senior (65 and over): \$3.50 Child (6 to 16): \$2 Family: \$10



Follow the saga of the French supply fleet as it rushed to the rescue of New France in spring 1760. Discover the variety of artifacts recovered from the French frigate Le Machault, scuttled during the naval battle. View authentic vestiges of the ship up close and a superb scale model (about 6 feet). And be sure and see the film recounting the highlights of the Battle of the Restigouche! Stroll through the exhibition rooms and chat with any one of several knowledgeable guideinterpreters. Meet some of the battle's eyewitnesses during a costumed theatrical re-enactment.

Length of visit: approximately 75 minutes

ENJOY YOUR VISIT TO THE **FULLEST**

- Get your National Park Reserve information kit. In it, vou'll find a wealth of useful information for planning your trip and making your stay more eniovable.
- Explore the villages of the Mingan region and discover their charms!
- If you're a seafood-lover or a connoisseur of wild berries, the Mingan region has everything it takes to tickle your taste buds.
- · For kayakers and pleasure boaters, the region offers many idyllic spots to discover and enjoy. Before venturing out on the sea, check the latest weather conditions. Be sure you've mastered the fundamentals of navigation. For greater safety, contact OPS Kayak de Mer, a seakayaking safety organization, or the Coast Guard.
- · Don't miss the boat! Be sure to make reservations for boat service and lodging.

SERVICES







THE MINGAN REGION IS A DAUGHTER **OF WATER**

Approximately 870 km from Québec via Route 138 East.

This national park encompasses thousands of islands and islets spread over 152 km, and is the only one of its kind in the world. Discover striking natural sculptures, astonishing plant life, and unusual birds. Let your gaze gambol over the Mingan Archipelago's singular scenery!

HOURS

◆ Mid-June to late August

> However, some services, including access to the islands, are offered before and after this period.

Contact park staff for further details.



(418) 538–3285 (in season)

> (418) 538-3331 (off-season)



(418) 538-3595



www.pc.gc.ca/mingan

Atlantic puffins Parks Canada / B. Roberge



ENTRANCE FEES

Subject to change. For further details, call or consult the Website.

Adult: \$5.50 Senior (65 and over): \$4.75

Child (6 to 16): \$2.75 Family: \$13.75

Seasonal pass also available.

Camping fees: Primitive camping: \$14/site/night

Group camping: \$4/person/night

Fire permit mandatory: \$7/camping permit/night

Extra: Fees are charged by private transporters authorized by Parks Canada to offer boat service to the islands. These fees vary depending on the destination and the type of service provided



51

FLOWER POTS TO PUFFINS

SPECTACULAR SCULPTURES

"Flower pots" is the local term for these monoliths that have eroded into their present shape through a combination of waves and freezing and thawing. Forty-odd limestone islands and islets are dotted with a thousand and one bizarrely twisted sculptures. Taken together, these striking natural works of art form the largest such concentration in Canada!

A DREAMSCAPE

The Mingan Islands are home to a variety of ecosystems, including woodlands, coastlines, barrens, peat bogs, cliffs and lakes. The rock type, climate and sea combine here to create an environment favoured by a variety of plants.

BIRDLAND

Feathered wildlife on the archipelago is represented by some 25 000 bird couples of 12 different species. These include the Atlantic puffin, with its distinctive brightly coloured bill.

GUIDED WALKING TOURS

Do stunning geological formations, distinctive flora and a rich history inspire you? Walk along the coast accompanied by a heritage guide around Grosse Île du Martineau. At night, you can experience a walk by lantern-light.

Length of visit: approximately 3 hours

DAILY ACTIVITIES

Do monoliths, fossils, plants, birds, and history intrique you? On Île Niapiskau, Île du Fantôme, Île Quarry, Île Nue de Mingan, and Île aux Perroquets, a heritage guide will be happy to share his or her knowledge with you.

Length of activity: 1 hour



Interpretation on Île Quarry Parks Canada / S. Cloutier



Bird's eye Primrose Parks Canada/M. Boulianne

DISCOVERY BECKONS

At Longue-Pointe-de-Mingan, and Havre-Saint-Pierre, liven up your evenings by taking part in one of the many cultural activities offered to visitors. Excellent ways to learn more about the treasures of the Mingan region await you.

Schedule available at the start of the season.

HIKE AND CAMP

To tour the beauties of this archipelago is to wonder as you wander. Let yourself be lulled by the lapping of the waves, the singing of the birds, and the whisper of a sea breeze. And if you are tempted to linger here, why not plan to stay in one of the superb campsites on the Mingan Islands?



Parks Canada/É. LeBel

Foghorn Station "Walking by the light of a capaillou" Parks Canada/ L. Côté

Bas-Saint-Laurent Charlevoix Manicouagan Saguenay-Lac-Saint-Jean **TOURIST REGIONS**

ENJOY YOUR VISIT TO THE

FULLEST

- Experience the marine park via its Discovery Network. All the details can be found in the Visitor's Guide, available at 1 888 773-8888.
- Visit the Fiord Interpretation Centre in Baie-Éternité to discover the unique features of the Saguenay.
- Watch belugas without disturbing them; the headlands at Pointe-Noire and Baie-Sainte-Marguerite offer fabulous vantage points from which to scan the sea.
- Treat vourself to the marine park's most delightful discovery! On your own or with your family, attend one of the talks offered by the marine park and its partners.

SERVICES













SAGUENAY-ST. LAWRENCE MARINE PARK

NATIONAL MARINE CONSERVATION AREA OF CANADA

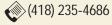
WHERE THE ADVENTURE OF DISCOVERY BEGINS

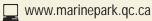
Sea kayaking, hiking, underwater diving, and a tour of a lighthouse; these are but a few of the activities allowing you to enjoy this marine park to the fullest. The marine park is managed jointly by the governments of Canada and Quebec, and borders four tourist regions: Saguenay-Lac-Saint-Jean, Charlevoix, Manicouagan, and Bas-Saint-Laurent.

At the fifteen sites that make up the Discovery Network in the marine park, there are open-air activities and interpretation centres that help visitors to truly experience the sea, shoreline and island environments. This year, be sure not to miss the brand new Marine Environment Discovery Centre, in Les Escoumins, where you can learn the astonishing underwater secrets of the St. Lawrence River. The Saguenay-St. Lawrence Marine Park, with its wealth of ecosystems and the many species that meet there, is sure to satisfy your taste for adventure and discovery.

™ Parks Canada 182 De l'Église St., P.O. Box 220 Tadoussac, Quebec GOT 2A0

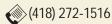
(418) 235-4703

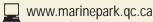




Parcs Québec 91 Notre-Dame St., Rivière-Éternité, Quebec GOV 1P0

(418) 272-1509





Saguenay (Baie Éternité) Parks Canada / J.-F. Bergeron

> Purple sea star Parks Canada / Y. Boivin et C. Harvey





CAP-DE-BON-DÉSIR

INTERPRETATION AND OBSERVATION CENTRE

ENJOY YOUR VISIT TO THE FULLEST

- Accompanied by naturalists, explore the coastal zone and the marine world of the estuary.
- · Travel the region's shoreline aboard a sea kayak.

ĦP ➡ □

In Les Bergeronnes, 230 km from Québec via Route 138.

Seals, finback whales, and belugas are all to be seen from the tranguil rocks of the cape, a light station located on the shores of the St. Lawrence maritime estuary. It all adds up to a spectacular sight!

HOURS

Mid-June to mid-October

ENTRANCE FEES

Subject to change. For further details, call or consult the Website.

Adult: \$7 Senior (65 and over): \$6 Child (6 to 16): \$3.50 Family: \$17.50

IN SEASON



(418) 232-6751



(418) 232-6502



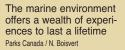
www.marinepark.qc.ca



How did the ship's captains and crews master the St. Lawrence on their mission to a new land? To find out, take in one of the centre's interpretation activites. Like your predecessors, you'll experience the thrill of exploration.

Length of visit: approximately 90 minutes





Manicouagan TOURIST REGION

MARINE ENVIRONMENT **DISCOVERY CENTRE**

Charlevoix TOURIST REGION

POINTE-NOIRE

INTERPRETATION AND OBSERVATION CENTRE

ENJOY YOUR VISIT TO THE **FULLEST**

- Visit the permanent exhibition at the Marine Environment Discovery Centre in Les Escoumins and, in the company of our naturalists, discover the underwater world of the St. Lawrence.
- The St. Lawrence marine estuary offers you a variety of unique vantage points from which to behold its surprising treasures: landbased marine mammalwatching locations, an amphitheatre showcasing the underwater world of the St. Lawrence, and a scuba diving centre.

SERVICES









Naturalist divers at the Marine Environment **Discovery Centre** Parks Canada / N. Boisvert

In Les Escoumins, 240 km from Québec via route 138.

Ten kilometres east of Cap de Bon-Désir, come and discover the new Marine Environment Discovery Centre. The starring attraction, "Le Saint-Laurent en direct," is an interactive activity designed to let you in on the secrets of the seabed, without requiring you to get even so much as your feet wet! Thanks to live broadcasting technology, you can "virtually" dive right in next to a team of naturalist divers and enjoy a one-of-a-kind underwater experience. Take advantage of our diving guide services or our equipment rental, available for certified divers.

HOURS

◆ Mid-June to mid-October

IN SEASON



(418) 235-4414



(418) 235-2515



www.marinepark.qc.ca

CATERING TO SEA-LOVERS

ENTRANCE FEES

Subject to change. For further details, call or consult the Website.

Adult: \$7

Senior (65 and over): \$6 Child (6 to 16): \$3.50 Family: \$17.50

Pointe-Noire Observation Centre Parks Canada / J. Audet

ENJOY YOUR VISIT TO THE FULLEST

- · Chat with naturalists to learn more about navigation aids and the history of the region or watch the ocean liners gliding up or down the river.
- On your own or with your family, discover the astonishing underwater world of the St. Lawrence River at the Marine Environment Discovery Centre, in Les Escoumins.

SERVICES













In Baie-Sainte-Catherine, 205 km from Québec via Route 138, two minutes from the Tadoussac ferry.

Pointe Noire is a preferred setting for whale watchers with its unimpeded view of the Saguenay Fjord and St. Lawrence Estuary. It is the ideal location to learn about why whales are present in the area in such impressive numbers. It is also one of the best land-based beluga observation sites. So, keep your eyes peeled!

HOURS

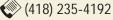
◆ Mid-June to mid-October

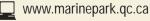


(418) 237-4383 (in season)

> (418) 235-4703 (off season)







ENTRANCE FEES

Subject to change. For further details, call or consult the Website.

Adult: \$5.50

Senior (65 and over): \$4.75 Child (6 to 16): \$2.75

Family: \$13.75

A SEA OF ACTIVITIES

The marine environment contains a thousand and one secrets. To uncover some of them, take part in one of five interpretation activities available. Follow, for example, the ups and downs in the life of a St. Lawrence shellfish or become the confidant of Lumina, the wife of the former lighthouse keeper.

Length of visit: approximately 1 hour



ocean liners safely through the estuary's above-and belowwater pitfalls. Then, with a time machine, travel down the centuries of major technological discoveries that have enabled mankind to explore the underwater

world.

A TANTALIZING MENU OF ACTIVITIES

When you take part in the Center's interpretation activities,

you'll be introduced to a St. Lawrence river pilot, whose line

Length of visit: approximately 1 hour





FORGES DU SAINT-MAURICE NATIONAL HISTORIC SITE OF CANADA

ENJOY YOUR VISIT TO THE FULLEST

- Take advantage of the many attractions in Trois-Rivières, a city of history and culture. Get the "Escapade culturelle" passport, the perfect quide to feel the pulse of the
- The region's "must-sees" include La Mauricie National Park of Canada. La Cité de l'énergie, the Québec Museum of Folk Culture and the old prison associated with it.
- Visit the former Shawinigan Aluminum Smelting Complex and the Church of Notre-Damede-la-Présentation, recognized as national historic sites.

SERVICES









In Trois-Rivières, 150 km from Montréal and Québec via "Autoroutes" 40 and 55 North, Exit 191, Near the Trois-Rivières bicycle path.

As Canada's first ironmaking industry, the Forges du Saint-Maurice produced, during its 150-year lifespan, iron and cast iron products for military and domestic uses. Visit the Grande Maison and the blast furnace, and follow the development of this industrial community. Be sure to discover the thousand and one archaeological remains that can be spotted in this place abounding in history!

HOURS

Daily

- ◆ May 13 to September 4 9:30 a.m. to 5:30 p.m. last admission: 4:30 p.m.
- ◆ September 5 to October 9 9:30 a.m. to 4:30 p.m. last admission: 4 p.m.

Group visits available from mid-October to mid-May by reservation only

ENTRANCE FEES

Subject to change. For further details, call or consult the Website.

Adult: \$4 Senior (65 and over): \$3.50 Child (6 to 16): \$3 Family: \$10



(819) 378-5116



(819) 378-0887



www.pc.gc.ca/forges



Relaxing moments near the blast furnace Parks Canada / E. Kedl

FROM THE BLAST FURNACE TO THE LOWER FORGE – WITH THE GRANDE MAISON IN BETWEEN!

Explore not one but three original centres. In the blast furnace, the primary production site, see how cast iron was made in the 18th and 19th centuries. Inside the Grande Maison – a combination of store and ironmasters' house – discover a museum, scale models, plus a 27-minute sound-and-light show relating to the life of a worker in 1845. Back outside, accompanied by a guide-interpreter, visit the lower forge along the shores of the St. Maurice River. There, still rising proudly, is the only "finery" chimney of its kind in Canada.

Are you geared up for self-quided tours? Then you'll enjoy the 25 interpretation panels leading you along the historical trails.

> Interpretation inside the blast furnace Parks Canada / E. Kedl





LA MAURICIE NATIONAL PARK OF CANADA

ENJOY YOUR VISIT TO THE FULLEST

- Get your copy of the park's Visitor Guide. In it, vou'll find all the information you need to get the most out of your visit. For information, dial: 1 888 773-8888.
- Get your trip off to a good start by visiting the Interpretation Centre in Saint-Jean-des-Piles, Now showing: exhibitions, interactive games, and a 3D slideshow.
- Explore the 63-km-long Parkway. Along the way, witness the beauty of Laurentian panoramas and pull over to read one of several interpretation panels.
- Get your copy of the park's discovery map and prepare to get the inside story of the backcountry.
- Extend your stay in the region's various bed and breakfasts, inns, and hotels. For information. call: 1 800 567-7603.

SERVICES











Two hours from Montréal and Québec via "Autoroutes" 40 and 55 North, Exit 226 in the direction of Saint-Jean-des-Piles.

A HAVEN OF CONSERVATION WHERE LEARNING, PLAYING AND DREAMING **COME NATURALLY**

With its landscape of lakes and forests, crisscrossed by hills and streams, La Mauricie National Park is an exceptional conservation site. A stunning variety of flora and fauna have made it their home. Partake of the spirit of this site year-round, and be a part of efforts designed to protect this exceptional habitat. A visit to the park is also an excellent opportunity to connect with the history of the people who shaped the identity of the St. Maurice region.

HOURS

- ◆ May 12 to October 15 Daily
- From the end of December to March 31 for cross-country skiing and winter camping

FEES

Subject to change. For further details, call or consult the Website.

Park access:

\$3.50 to \$7/person

Camping: \$23 to \$25 Canoe-camping:

\$14 to \$22

Lodges: \$13 to \$28/person **Cross-country skiing:** \$4.50 to \$9/person

> Mooses Parks Canada / J. Pleau

Laurentien Trail:

\$36/trip/person

Reduced rates for families and groups Fees applicable for certain

other activities

Information:

(819) 538-3232

Camping reservations: 1 877 737-3783 www.pccamping.ca

Lodge reservations: (819) 537-4555

(819) 536-3661

www.pc.gc.ca/mauricie



IT'S ALL A QUESTION OF INTERPRETATION!

Aboard a Rabaska canoe, relive the era of the Attikamekws or delve into the mysteries of a lake. Take a cruise on the Saint-Maurice River or enjoy one of the evening talks given in the park's amphitheatres. At La Mauricie, you're always welcome to put yourself on familiar terms with Laurentian nature.

If forests hold a powerful attraction for you, set out on the "nature hunt" at lac Étienne. It's a special guided interpretation activity that's accessible to all, including visitors in wheelchairs. Read the brochures and interpretation panels to pack more pleasure into your excursion over several designated trails.

ADDITIONAL ACTIVITIES

CANOE-CAMPING

Paddle across tranquil lakes and portage over the same trails once used by the Aboriginal peoples and the coureurs des bois. You'll be carried away by the magic of the Laurentians.

HIKING

Explore a multitude of trails from 1 to 75 km in length, and let the stillness of this vast, protected territory work its

charm on you. When fall arrives, contemplate the multicoloured canvases put on view by the Laurentian forest.



Put down stakes on one of the park's three designated campgrounds, all located in wooded areas. The Rivière-à-la-Pêche campground offers sites with electricity. You should reserve your site as early as possible, from spring onward.



A study in contrasts Parks Canada / M. Mills

"On the traces of the Attikamekws" Parks Canada / J. Pleau



CROSS-COUNTRY SKIING

Whether you're a beginner, intermediate, or expert skier, enjoy the network of 80 km of tracked and groomed trails. There are heated shelters every 5 km. Glide on through winter!

LODGES

Take advantage of cozy, comfortable lodging year-round. Holiday at the Wabenaki and Andrew lodges and relive the glory years of the hunting and fishing clubs. These heritage buildings are at the heart of a vast network of trails and lakes. Reservations required.



Discoveries Parks Canada / J. Pleau

An unforgettable stay in canoe-camping Parks Canada / J. Pleau



Planning a Visit to a National Park or a National Historic Site Elsewhere in Canada?

To receive FREE trip-planning information on Canada's National Parks and National Historic Sites in other provinces and territories, call today: 1 888 773-8888 or visit:

www.pc.gc.ca




© Her majesty the Queen in right of Canada, represented by the Chief Executive Officer of Parks Canada, 2006
Cat# R64-208/2006E ISBN: 0-662-42060-8
Cette publication est aussi disponible en français.

Front Cover:

Mingan Archipelago National Park Reserve of Canada, Parks Canada / S. Larose

Back Cover from the top down:

Cartier-Brébeuf National Historic Site of Canada, Parks Canada / J. Beardsell Fort Chambly National Historic Site of Canada, Parks Canada / N. Rajotte Fort Chambly National Historic Site of Canada, Parks Canada Forges du Saint-Maurice National Historic Site of Canada, Parks Canada / P. Ferrer



400 YEARS!

Between 2004 and 2008, Canada is celebrating four centuries of French presence in North America. If you want to sample the many activities offered at the National Historic Sites of Canada, four years is barely long enough!







- At the Fort Temiscamingue National Historic Site of Canada, explore the fur trade of the 17th and 18th centuries. Relive the rivalry between the French and English for monopoly of the fur trade.
- During Cartier's second voyage, in 1535, he passed a difficult winter on the shores of the Saint-Charles river, near the village of Stadacona. Relive Cartier's voyages and the meeting of the French and Iroquois at the Cartier-Brébeuf National Historic Site. You can also discover the work of the Jesuit missionaries that came to educate and evangelize the Amerindians in 1625.
- Under the French regime, work was begun constructing the first locked canals of the St.Lawrence River, including the "rigolet" canals. Come discover the remains of this centuries-old canal while enjoying the pastoral setting of the Coteau-du-Lac National Historic Site, located near Valleyfield.
- At the Forges-du-Saint-Maurice National Historic Site, explore the first ironworks in the country and discover the rich heritage left by an industrial community that combined tradition and innovation for 150 years.