

## MOUNTAIN HIGHS ARE WAITING FOR YOU!








rks Par nada Cai Canadä



A premier destination nestled within 6,641 sq kms of mountain awe. It's the quintessential mountain playground for hiking, biking and camping.

Park Size: 6,641 sq km Established: 1885 Highest Peak: Mount Forbes 3,612 m Highlights: Moraine Lake, Peyto Lake, Icefields Parkway, Parker Ridge Trail, Bow Valley Parkway, Lake Louise, Johnston Canyon, Sulphur Mountain, Sunshine Meadows, Lake Minnewanka, Lake Agnes, Tunnel Mountain Drive, Vermilion Lakes, Town of Banff, Banff Upper Hot Springs



Rundlestone architecture, bubbling mineral waters, and the small cave that gave rise to a huge idea, the birthplace of Canada's national parks.

**Highlights:** Just minutes from Banff Avenue. Interactive programs, exhibits and a giant four-screen high definition visual experience. Take the Discovery Tour or join us after hours for Cave Lantern Tours or Cinema Under the Stars. Explore the scenic marsh boardwalk, a favourite destination for local bird watchers and wildflower enthusiasts.



GLACIER NATIONAL PARK

Park Size: 1,350 sq km Established: 1886 Highest Peak: Mount Dawson 3,373 m

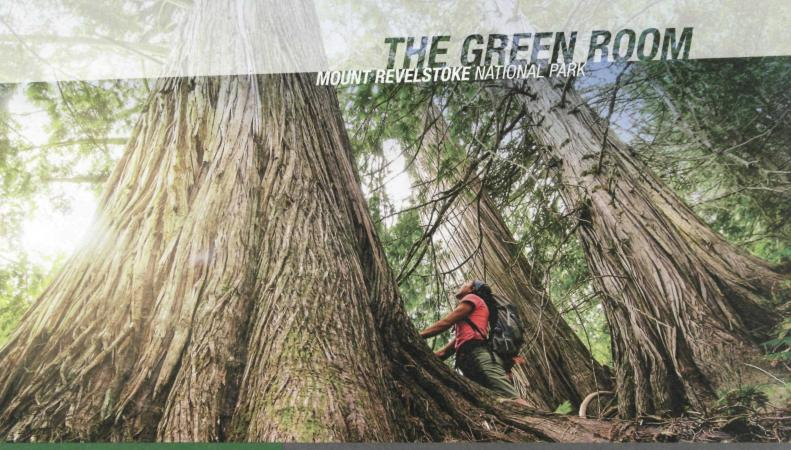
Beaver Valley area, Hemlock Grove Boardwalk, Loop Brook area

Highlights: Rogers Pass Discovery Centre, Illecillewaet area, Rogers Pass National Historic Site,

mountain town tame its wild heart.

Push yourself to the limit with an

exhilarating high-country experience.



Look up, way up. Immerse yourself in an amazing cedar rainforest on easy boardwalk trails.

Park Size: 260 sq km Established: 1914 Highest Peak: Mount Coursier 2,563 m Highlights: Meadows in the Sky Parkway, Nels Nelsen Historic Area, Giant Cedars Boardwalk, Jade Lakes area, Skunk Cabbage Boardwalk, Eva and Miller Lakes area



Challenge yourself on an epic hike to one of two world famous fossil sites!

Admire glaciers and waterfalls up close.

Park Size: 1,313.1 sq km Established: 1886 Highest Peak: Mount Goodsir 3,567 m Highlights: The Spiral Tunnels, Yoho Valley, Emerald Lake, Burgess Shale, Takakkaw Falls, Field, Wapta Falls, Kicking Horse Campground




Reconnect and Relax. Take a dip in the Radium Hot Springs, cook dinner over the campfire and gaze up at the night sky. Park Size: 1406.4 sq km Established: 1920 Highest Peak: Deltaform Mountain 3,424 m Highlights: Burgess Shale, Radium Hot Springs, The Rockwall Trail, Redstreak Campground, Floe Lake, Stanley Glacier Trail, The Paint Pots, Marble Canyon



Come play tag with the Waterton wind and let your spirit (and your kite) soar.

Park Size: 505 sq km Established: 1895 Highest Peak: Mount Blakiston 2,940 m Highlights: Waterton Townsite, The Bears Hump, The Prince of Wales Hotel, Akamina Parkway, Red Rock Parkway





Don your western gear and immerse yourself in stories of ranching pioneers.



Lake Louise Visitor Centre: 403-522-3833 Banff Lake Louise Tourism: 403-762-8421 banfflakelouise.com

Tourism Jasper: 780-852-6236 jasper.travel

Hot Springs: 1-888-347-9331 tourismradium.ca Accommodations. restaurants and activities in Field: field.ca

tourismgolden.com

250-837-7500 Tourism Revelstoke: 250-837-5345 seerevelstoke.com

403-859-5133 Waterton Chamber of Commerce: mywaterton.ca







