

**JASPER** 

**NATIONAL** 

**PARK** 

**LEGEND** 2 INFORMATION CENTRE

CAMPING HOSTEL

Glaciers Mountain peak

DISTANCES		
Jasper Townsite to	МІ	КМ
BANFF	178	281
CALGARY	256	404
EDMONTON	234	370
HINTON	50	79
LAKE LOUISE	143	226
MOUNT ROBSON	57	88
PRINCE GEORGE	230	363
PRINCE RUPERT	697	1101
VANCOUVER		
VIA ROGERS PASS	680	1074
VIA COQUIHALLA HWY	523	805
VIA TRANS CANADA HWY	540	853

springs in the Canadian Rockies! Along the way, stop at the Pocahontas Interpretive Trail just off Highway 16 on the Miette Road to learn about the history of coal mining in the area. Pocahontas Campground is 3 km up the road. Farther along, look for a springs include: Parks Canada soaking pools, a cool pool, a food concession, an interpretive trail, a picnic area, some outstanding day hikes and a privately-owned motel. Road and facilities are open mid-May to mid-October.

### Maligne Canyon (11.5 km from Jasper)

The Maligne River plunges 23 m into a steep-walled gorge of limestone bedrock. A self-guiding trail takes you over six different **footbridges**, providing spectacular views of the canyon en route. A privately owned teahouse is located adjacent to the parking area.

served basis. Check in early for best selection. A daily fee is charged with a maximum allowable stay of two weeks in one campground. Camping fees vary with services provided. Consult the Mountain Guide for a current listing of fees and services. If a camparound is full, park staff will direct you to other locations. Enjoy your stay!

**CAPACITY AND FACILITIES** 1. POCAHONTAS 130 sites & 10 walk-in tent sites, flush toilets

hot and cold running water 2. SNARING RIVER 56 sites & 10 walk-in tent sites. kitchen shelters, dry toilets 16 km

WHISTLERS

. WAPITI

781 sites, kitchen shelters, flush toilets. trailer sewage disposal, hook-ups, showers, wheelchair accessible washrooms & showers 366 sites, kitchen shelters, flush toilets,

showers, electrical hookups . WABASSO 232 sites & 6 walk-in tent sites, flush toilets, hot 16 km and cold running water, trailer sewage disposal

. MOUNT KERKESLIN 42 sites, kitchen shelter, dry toilets 7. HONEYMOON LAKE 35 sites, kitchen shelters, dry toilets,

8. JONAS CREEK 13 sites & 12 walk-in tent sites. kitchen shelter, dry toilets

9. COLUMBIA ICEFIELD 22 tent sites & 11 walk-in tent sites. kitchen shelters, dry toilets

0. WILCOX CREEK 46 sites, kitchen shelters, dry toilets trailer sewage disposal

Most campgrounds open mid-May to early September; limited facilities for off-season winter camping available during the rest of the year

### Medicine Lake (27 km from Jasper)

A most peculiar lake. The Maligne River flows in but there is no surface outlet. Instead, the water flows underground for many kilometres, emerging in such places as Maligne Canyon and Lac Beauvert. Look for an interpretive plaque describing this phenomenon at the first lakeshore viewpoint on your

### Maligne Lake (48 km from Jasper)

Maligne Lake is the largest lake in Jasper National Park (22 km long) and the deepest (97 m). Renowned for its scenery and its fishing, the area also offers exceptional hiking opportunities. A concession provides cruises to the south end of the lake, rowboat rentals, fish guiding, trail riding and restaurant service. Day use area only; no overnight accommodation, gas or camping.

### BEARS

Sunwapta Falls (55 km from Jasper)

Icefield Centre (103 km from Jasper)

a gift shop. Open May to October.

All bears are dangerous. If you see a bear along the road, park safely and view only from your vehicle.

A short access road next to the motel takes you to the parking area. The falls tumble

into a limestone gorge rather like Maligne Canyon. Motel and restaurant are open

The Columbia Icefield: visual high point of the Icefields Parkway. An access road

For your own safety, do not walk on the glacier without proper equipment and a knowledgeable guide. The Icefield Centre combines all services under one roof along with impressive views of numerous glaciers and surrounding peaks. Parks Canada offers trail and visitor information and impressive interpretive exhibits. Commercial

services include "Snocoach" rides on the Athabasca Glacier, a hotel, a cafeteria and

takes you to an interpretive trail leading to the toe of the Athabasca Glacier.

### IT IS ILLEGAL TO FEED WILDLIFE A FED BEAR IS A DEAD BEAR.

# "The length of three buses..."

to Prince George

Parkway 93A (7 km from Jasper)

says Wes Bradford, wildlife-human conflict specialist in Jasper National Park


This is the distance you should keep from elk at all times. This is especially true during calving and mating seasons.

Females are extremely dangerous in May and June. Males are extremely dangerous in September and October.

Elk have seriously injured people and even attacked vehicles.



### working toward a sustainable future



**BEARS** THE **WOODS?** 

THE ANSWER IS NO. Bears, particularly grizzly bears, roam a surprisingly large territory in search of food, shelter and potential mates. Their territories know no boundaries and their survival depends upon the secure habitat found in national and provincial parks, as well as in forest areas managed for broader industrial

FOOTHILLS MODEL FOREST and its partners conduct grizzly bear and other wildlife research. Jasper National Park is a principal sponsor of the Foothills Model Forest program and makes up 40 percent of the FMF landbase. Through shared research and positive relationships with park neighbours, park managers may more successfully manage the park as part of the larger regional ecosystem.

THE RESULT? Canadians working together for healthy grizzly bear and other wildlife populations today and into the future.



### **Mount Edith Cavell** (29 km from Jasper)

MT. ROBSON

An alternate route between Jasper townsite and Athabasca Falls, following the old highway. Several scenic picnic areas with names like Otto's Cache and Meeting of the Waters are found along the way. The Mt. Edith Cavell road begins at km 2.5. Wabasso Campground is located at km 4.5. Access the Moab Lake fire road at km 10.

PROVINCIAL PARK

Edith Cavell was a heroine of World War 1. A switchback road (no vehicles >7m) climbs 14.5 km to a picnic area under the mountain's spectacular north face. Excellent views of the Angel Glacier and a self-guiding trail. A busy place with limited parking, try to visit before 10 am or after 3 pm. Road is open June to October

### Athabasca Falls (30 km from Jasper)

The Athabasca River pours into a narrow canyon cut in a very hard, quartz-rich rock. A thundering spectacle with a bridge and platforms at the better vantage points. Picnicking. Junction with parkway 93A.

You are standing on historic ground. Jasper National Park is part of a World Heritage Site and has five National Historic Sites within its

- influential examples of the rustic design tradition in Canada's national parks.
- David Thompson and other early adventurers during the mid-1800s. Viewpoint about 25 km south on the Icefields Parkway.
- major transportation route through the Rocky Mountains. Plaque 9 km
- Plague at Rocky River, 31 km east of town.
- Henry House is the site of an 1811 North West Company post. Plaque on

### **Historic Walking Tour**

Take a walk into the past. Many of Jasper's heritage buildings are a short walk away. The Friends of Jasper National Park conduct tours to some of the town's most interesting buildings and there is a park publication that offers a self-guiding option entitled "Jasper...A Walk in the Past".

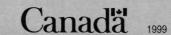
Hikers and skiers planning to stay overnight in the backcountry are required to purchase a Wilderness Pass. These are available at the Townsite Information Centre year round and at the Icefield Centre May to October. Topographic maps, trail information and reservations are also available at these centres.

NATIONAL

PARK

Anglers must obtain a National Parks fishing permit, available at information centres, campgrounds and sporting goods stores in the park and must obey the park's fishing regulations. A free copy of the Fishing Regulations Summary is distributed upon purchase of fishing permits.

Boating in rowboats and canoes is allowed on most of the ponds and lakes in the park. Boats with electric motors without on-board generators are allowed on most road-accessible lakes. Use of gas-powered motors is restricted. Ask Parks staff before launching.

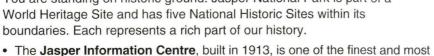


# JASPER TOURISM AND COMMERCE

Partners with Parks Canada in the provision of visitor information, Jasper Tourism and Commerce now operates out of the Town Information Centre during the summer.

They provide information on accommodation, tours and other services provided by Jasper's businesses. Phone 852-3858 or write care of Box 98, Jasper, Alberta T0E 1E0.





- Athabasca Pass was a major fur trade transportation route traversed by
- Yellowhead Pass, referred to by early fur traders as "leather pass" is a
- Jasper House is the archaeological remains of a 1829 fur trade post.
- Highway 16 on the town bypass.

HAMBER

PROVINCIAL

PARK

# WHITEWATER RAFTING (JASPER) LTD.

We provide 8-person, self-bailing paddle rafts. licensed guides, wet suits, paddles life jackets, rain gear and transportation.



### Athabasca River (Grade 2)

Daily round trip departures from the Jasper Townsite. Rain or shine, these trips are enjoyable for all ages from 6 to 96.

Sunwapta River (Grade 3)

Round trip departures from Sunwapta Falls Resort. Participants must be fit and strong

Rates: from \$38 (including GST). Children 6-12 half price. Group rates available Reservations: at Whitewater Car Wash in the Stan Wright Industrial Park •OR•

White Water Rafting (Jasper) Ltd., Box 362, Jasper, AB T0E 1E0, 852-7238 (RAFT), FAX 852-3623.

TOLL FREE 1-800-557-7238



# **JASPER** RAFT TOURS

Explore a route of the fur traders. Safe, comfortable, scenic raft/float trips on a "Heritage River", the Athabasca. Oar powered rafts guided by National Parks licensed guides.

May 15th to September 30th \$41 adults; \$16.05 children under 16; kids under 6 raft for free.

2½-3 hour trip; transportation included.

Departs the train/bus station at: Until June 20th 12:30 pm only Jun 21-Aug 18 9:00 am, 12:30 pm, 7 pm Aug 19-Sep 1 9:00 am, 12:30 pm September 2-30 12:30 pm only

For tickets call or go to: Jasper Adventure Centre 852-5595

> Brewster Tours 852-3332 located in the train/bus station

# CAR WASH

**EXTRA-CLEAN EFFICIENT BAYS** FOR CARS, TRUCKS, RV'S AND BUSES

- \* Foam Brush
- \* Pre-soak
- \* Hot Wax
- \* Bug Remover
- \* Tire & Engine Cleaner
- \* High Pressure Soap Wash
- \* High Pressure Rinse
- \* Vacuum in Each Bay

Open 10:00 am-5:30 pm 7 days a week

Telephone 852-7238

Jasper's only year-round wand wash is located just across the tracks in the Stan Wright Industrial Park

# **JASPER ADVENTURE**

- Watchable Wildlife Tours
- Interpretive Walks

- Dog Sled Tours
  Snowmobile Tours
- Snowshoe Tour XC Ski Tours •
- Maligne Canyon Icewalk Tours

station in the Chaba Theatre

In Jasper phone 852-5595

# CENTRE Accommodations · Van/Walking Tours · Mount Edith Cavell

- Miette Hot Springs
- Icewalk
  Birding
- · Rafting · Canoeing ·
- · Horseback Riding ·

· Ski - Snowboard - XC Rentals ·

- One Stop Convenience

Located across from the train/bus

1-800-565-7547







610 Patricia Street Centre **Upstairs 852-3722** 



BOX 2541 JASPER, ALBERTA CANADA TOE 1E0

618 PATRICIA ST.

- Sales
- Service

A COMPLETE LINE OF RENTAL BIKES

QUALITY MOUNTAIN BIKES TRAILERS FOR KIDS

- 10% off -

WHEN YOU BRING IN THIS AD! TEL/FAX 780-852-3898 EMAIL freeride@telusplanet.net

# RAFTING

"From Mild to Wild"



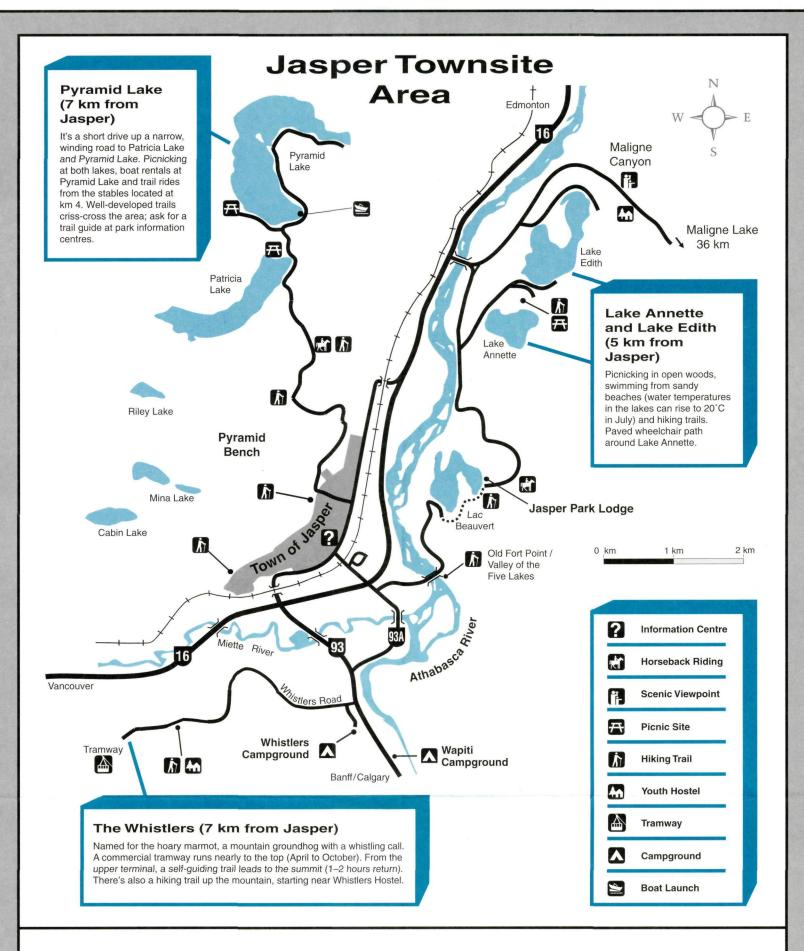
611 PATRICIA 852-4292

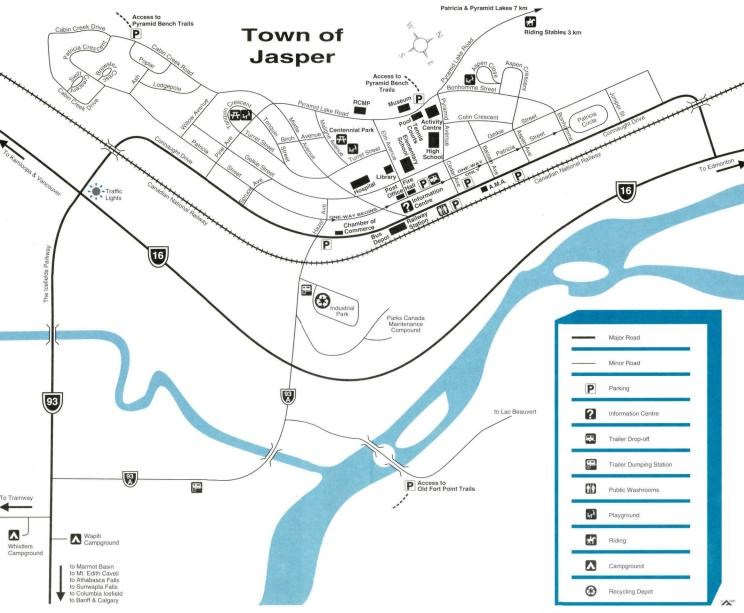


"The David Thompson Story"

"Edith Cavell Returns"

Two remarkable solo performances celebrating two extraordinary lives. Phone 852-4204 for showtimes...





### **Edge Control Outdoors**

"Quality Stuff for the Great Outdoors"

### Summer

Helly Hansen & Lowe Alpine Outdoor Clothing • • Hiking & Casual Footwear • • Camping Supplies • Backpacks •

### Winter

 K2 & Volant Test Centre
 Overnight Service • Ski & Snowboard Rentals • Ski Clothing •

852-4945

N THE WALKWAY AT 614 CONNAUGHT DRIVE

# 852-4945

- GUIDED TOURS -

Walks and Talks Jasper

"Walk with our guide to Jasper's spectacular places"

• Mount Edith Cavell Meadows •

Maligne Canyon and Lake Trails

Wildlife and Bird Watching

Snowshoe and Cross-country Ski Tours

**Hotel or Home Pickup** 

# HORSEBACK RIDING

An Authentic Western Canadian Experience One, two and three hour trail rides Pony rides • Carriage rides

BBQs in an open air log gazebo for groups

Pyramid Lake Rd, 4 km (2.5 mi) from Jasper Townsite Box 1200, Jasper, AB T0E 1E0 • Fax 852-7106

(780) 852-3562

# N THE WALKWAY AT 614 CONNAUGHT DRIVE MILE BE SOTOHY

Color Lab



852-5525

600 Patricia St.

# Your one stop for...



**ELECTRONICS & HOUSEWARES** 

625 Patricia St. 852-5555

## HERITAGE CABS 852-5558

"JASPER'S FINEST TAXI SERVICE"

24 Hour Service • 365 Days a Year Campground Shuttle Service Non-Smoking Vehicles Trailhead Drop-Off Service

Bilingual, Friendly, Knowledgeable Drivers 15-Passenger Vans Available "WE COVER THE PARK"

# **Visitor Programs**

Friends offer a variety of free programs for visitors to the Park. Some of these programs include a walking tour of Jasper, the Junior Naturalist Program, Living with Wildlife and many other free programs. Also, the Friends organize many special events throughout the year. Call us about dates and times for our programs.

Friends offer a unique learning experience through the Jasper Institute of the Canadian Rockies. Every year the Jasper Institute offers a variety of courses about birds, flowers, geology and many other nature topics. Due to small class sizes, expert instructors and a hands-on approach to instruction our students get a unique wilderness experience. Call us about course times and fees.

### For more information call (780) 852-4767

Wildlife Programs **Education Programs** Park Improvement Projects Youth Programs

**Publications** 






• 2 Hot Mineral Pools • Cool Pool

44 km east of Jasper, 17 km south on the Miette Rd.

• Ashlar Ridge Cafe & Gifts





852-4161 www.ClimbCanada.com