

Quttinirpaaq National Park of Canada State of the Park Assessment (2018)



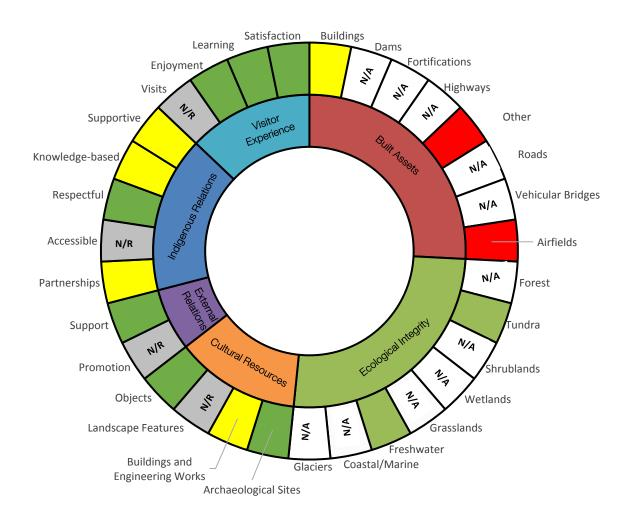
Prepared by:	Jenna Boon, Field Unit Superintendent, Nunavut Field Unit		
Approved:			
	Trevor Swerdfager Senior Vice-President Operations	Date	

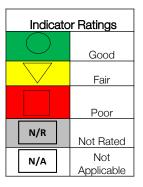







Overview of Indicators- Quttinirpaaq National Park





Ecological Integrity Indicators



Overview

This is the first Ecological Integrity (EI) assessment for Quttinirpaaq National Park. Following Agency direction for EI monitoring in northern parks, the EI monitoring program reports on two indicators: Tundra and Freshwater. The overall condition and trend assessment for Ecological Integrity is 'good' and considered 'stable'.

Plant phenology is rated as "good" and "stable". The program for the *ground temperature, thaw tube* and *plant community* measures is new and "not rated", as there is insufficient data for analysis available, although a baseline can be determined. The *water flow* program has a longer dataset, but a baseline cannot be determined yet as data was not collected during the same time-frames. These issues are being addressed. *Inuit Knowledge* measures have not yet been developed for the park.

The overall trend for the **Tundra Indicator** is determined to be 'stable'. The Circumpolar Active Layer Monitoring grid condition is rated as 'good', but with a declining trend. If the trend continues, it is anticipated that the condition will decrease to 'fair' by the next assessment. Continued monitoring is important as changes to the active layer will affect plant communities.

The **Freshwater Indicator** is determined to be 'good'. It reports on data from the Ruggles, the outflowing river from Lake Hazen, in conjunction with mercury levels in Arctic char, rated as 'good' and 'stable'. During the data analysis, it was noted that the water quality of inflowing rivers to Lake Hazen shows elevated levels of lead, zinc, iron and aluminum. Continued monitoring of the inflow rivers as well as the Ruggles is required to demonstrate whether these changes will impact water quality of the freshwater ecosystem. Encouraging research into the role of climate change on water quality may be beneficial. Including common elements for analysis between *Arctic char* contaminants and *water quality* measures may also be warranted.

National direction advises that El monitoring occur within the same watershed. For historical reasons (i.e. pre-existing monitoring plots and data), the Tundra monitoring program is based at Tanquary Fiord. The Freshwater program is based at the Lake Hazen watershed as it is conducted in conjunction with Environment and Climate Change Canada. Plans to establish a Tundra program at Lake Hazen will depend on the operational capacity to support it.

Couroca

Resource Conservation, Nunavut Field Unit, Ecological Integrity measure assessment summary Environment & Climate Change Canada, Derek Muir, Arctic Char Monitoring Data Natural Resource Conservation Branch, Parks Canada National Office

Cultural Resource Indicators

Indicators	Measures		
Archaeological Sites	Archaeological Sites		
Buildings and Engineering Works	Buildings and Engineering Works		
Landscapes and Landscape Features	Landscapes and Landscape Features	N/R	
Objects	Objects (Historical)	$\overline{\bullet}$	
	Objects (Archaeological)	\longleftrightarrow	

Sources Parks Canada Historical Objects Data at Tanquary Fiord 2017, Parks Canada Cultural Resources Monitoring DRB Collection 2013, CRM database for Quttinirpaaq, available literature (bibliography available)

Overview

Two waves of human migration have occurred over the past 5,000 years in what constitutes Quttinirpaaq National Park today. The artefacts, food caches, tent rings and subterranean houses left behind bear witness to this. In more recent history, polar explorers and military scientists have left behind signs of their presence and endeavours in Canada's High Arctic.

Archaeological Sites

A total of 296 archaeological sites have been recorded. Their overall rating is 'good'. The risk of disturbance by humans is low in most areas. Natural threats such as erosion, animal trampling and flooding exist, but are beyond Parks Canada's control. Archaeological excavation and recording of sites particularly vulnerable to natural threats should be considered.

Buildings and Engineering Works

The overall rating for buildings and engineering works is 'fair'. Out of a total of 38 buildings and engineering works located in the park, 31 are estimated to be over 40 years of age. Half of these originate from the Defence Research Board era between 1957-1962. Twelve of these assets have been assessed by the Federal Heritage Building Review Office (FHBRO) and came back as not classified. Evaluation under the Parks Canada Cultural Resource Management policy has yet to occur for assets that were not recommended for designation by the FHBRO or were not subjected to any evaluation.

In addition to the above are the three *Greenlandic* or *Peary huts* at Fort Conger. These are classified heritage buildings under the Treasury Board Policy on Management of Real Property. Regular monitoring has shown ongoing degradation; mitigation measures will need to be developed in the future.

Objects

Both historical and archeological objects are rated as 'good'. Historical objects of importance have been catalogued and are housed in PCA's archaeological collections facility in Winnipeg as well as the Canadian Museum of Civilization. A total of 14 artifacts were collected from sites vulnerable to natural disturbance for curation. The objects present at various sites in the park are considered to be in 'good' condition.

Landscapes and Landscape Features

These indicators are 'not rated' as not been identified yet.

External Relations Indicators

Indicators	Measures	
Promotion	Events	N/R
Support	Volunteers	

Overview

Quttinirpaaq National Park does not have dedicated External Relations staff to support outreach and engagement initiatives. More work directly involving the park's adjacent communities is necessary to increase awareness about the park and to build a sense of place.

Promotion

Promotion is "not rated" because contacts can't be specifically applied to this park as they are for all Nunavut parks.

Quttinirpaaq was identified to develop a Northern Iconic Experience (NIE) in 2014. A significant amount of promotional work has been conducted to increase awareness about the NIE and the park in general.

Quttinirpaaq is featured annually at the Nunavut Trade Show and Conference, the Toronto Outdoor And Adventure Show, the Northern Lights, the Kitikmeot and the Kivalliq Tradeshows to actively promote and increase awareness about the park. Quttinirpaaq is also actively featured in print and social media. Since 2009, 188 articles have been published about the park.

Google Street View Imagery captured in 2016 was showcased in Grise Fiord and Resolute Bay and launched online in 2017. The pro-active media reached over 1.5 billion people via print, online articles, broadcasts, radio interviews, and social media snapshots

Since 2015, Quttinirpaaq has maintained an active partnering agreement with Blackfeather Outfitters in order to jointly promote and facilitate experiences in the park.

Support

Since 2015, QNP has been offering the *Chef at the Top of The World* volunteer opportunity. Two or three individuals per year have volunteered their time to support camp operations by cooking for staff. In exchange, volunteers have been able to learn about the park first hand and participate in staff activities such as El monitoring or backcountry patrols.

Two student volunteers and two chaperones from Resolute Bay and Grise Fiord spent time in the park in 2017. This was the first direct student visit to the park since 2009. Students and chaperones learned about park operations, and provided support where possible.

Sources:

Annual Management Implementation Reports for Quttinirpaaq National Park 2010-2013 Nunavut Field Unit records managed by External Relations Team National Office Media Team.

Indigenous Relations Indicators

Indicators	Measures	
Indigenous Partnerships	Indigenous Collaboration in Heritage Place Planning and Management	
	Indigenous Collaboration in Heritage Place Operations	
Indigenous Accessibility	Indigenous Partner Access to Heritage Place Traditional Lands & Activities	N/R
Mutual Respect	Team Member Commitment to Building Mutual Respect, Trust and Understanding with Indigenous Partners	
	Extent of Reconciliation with Local Indigenous Communities	
Incorporation of Traditional Knowledge	Incorporation of Traditional Knowledge	N/R
Kilowieuge	Use of Indigenous Languages	
Support for Indigenous Communities	Economic Opportunities for Indigenous Peoples	
Communities	Capacity Building for Indigenous Peoples	

Sources: Inuit Impact and Benefit Agreement for Auyuittuq, Quttinirpaaq and Sirmilik National Parks, Field Unit statistics on employment, contracting Survey for QJPMC members

Indigenous Partnerships

Quttinirpaaq National Park is managed cooperatively through advice from the Joint Park Management Committee (JPMC). The Inuit Impact and Benefit Agreement (IIBA) for Auyuittuq, Quttinirpaaq and Sirmilik National Parks defines the terms and conditions of cooperative management. Parks Canada has been able to establish positive working relations with the members of the JPMC. Members were provided with a survey to give their input with respect to the ratings on this page. Trends are not provided for the ratings due to a very small data set.

Indigenous Accessibility

This indicator is 'not rated'. The park area has not been inhabited by Inuit for over 800 years. Due to the physical distance (650-800km) between the park and its adjacent communities, Inuit rarely have opportunity to access it. Traditional activities are rarely performed.

Mutual Respect

Working relations with the JPMC are 'good' as demonstrated through active participation in meetings as well as members' interest in remaining on the board for multiple terms. Five out of six board members are Inuit. Parks Canada presence in Resolute and Grise Fiord is sporadic, but reception of staff is typically positive. Relationship building is practiced through collaboration and cooperation.

Incorporation of Traditional Knowledge

Since Inuit have not lived or pursued traditional activities in the park, traditional knowledge has not been incorporated into the park's management to date. Inuit values however, are incorporated through the cooperative management model. Use of Indigenous Language is rated 'fair' and 'improving'. All public documentation is translated into Inuktitut. Inuit are encouraged to speak Inuktitut in the workplace however it is not the day-to-day working language.

Support for Indigenous Communities

This indicator is rated as 'fair' and 'stable'. The park's current organizational structure limits capacity building. To date, support and capacity building are mainly in the form of seasonal employment (no year-round positions other than the park manager exist) and short-term contracting opportunities. Other, minor economic spin-offs are from tourism to the park (visitors overnight in Resolute).

Visitor Experience Indicators

Indicators	Measures	
Visits	Attendance (person-visit)	N/R
Enjoyment	Enjoyed Visit	
	Satisfaction with Availability of Services	
	Satisfaction with Availability of Activities	N/R
	Satisfaction with Staff Demonstrating Passion	
	Satisfaction with Condition of Facilities	
Learning	Learned Something	
Satisfaction	Overall Visit Satisfaction	
	Satisfaction with Information Prior to Arrival	N/R

Staff orientations and general interactions with staff were considered important to this learning. People indicated that they would be interested in learning more about geology, glaciers and climate change, history and wildlife. Efforts are underway to create a self-guided walking tour of a

culturally significant area in the park as well as a pamphlet on local geology.

Satisfaction with Value for Entry

Sources: Parks Canada Attendance Reports Dashboard

Fee

Overview

Visitor numbers to Canada's most northerly national park are low due to the high cost of travel in the north (\$14,000 for round trip from Ottawa) complex logistics and time required (2-3 days travel one way) to get there. In spite of this, the park receives visitors every year. 2007-08 is considered the base year for visitation throughout Parks Canada—that year 138 visitors came to Quttinirpaaq.

The trend for visits is 'not rated' because the trend rating is based on the

average visitation for the last 5 years (51) compared to the base year (2007-08 of 138). A rating would demonstrate a significant downward trend, which is not a true representation of the actual trend, as cruise years and noncruise years should not be compared. Trends are rated where data from post trip surveys are available in spite of a small sample size. Three additional measures are 'not rated' because they were not included in the survey, or did not apply to the park. Visitor Information Programs (VIPs) are

not conducted in Nunavut and as such, are not available for the park.

Visits

The number of visits to Quttinirpaaq is heavily influenced by the availability of transportation: cruise ships and charter flights are the only way visitors can access the park. 2007 was a cruise ship year for Quttinirpaaq. Between 2008 and 2017, cruise ships visited the park three times. The average annual visitation to the park in these cruise ship years was 215. The average annual visitation for the park in the 7 years when cruise ships did not visit was 17 visitors.

Enjoyment

N/R

Post trip surveys were completed by 22 visitors between 2012 and 2017. 22 out of the 22 respondents totally agreed with the statement that "This place is meaningful to me." Some of the words they used to describe this sentiment included "unique", "wilderness", "beautiful", "top of the world", "remote" and "untouched".

Areas that received the highest ratings included cleanliness of outhouses, satisfaction with park staff conveying knowledge of the park, courteous park staff, service in the official language of choice, demonstrating a passion for the park, and condition of park facilities.

Learning

20 of the 22 respondents totally agreed with the statement "Thanks to my visit, I have learned something about the natural heritage of this park."

Built Assets Indicators

Indicators	Measures	
Buildings	All types, including visitor or other user accommodations	\
Airstrips	Airfield	↓
Other	Water Reservoir	

Overview

Quttinirpaaq National Park has 3 basecamps located within the park. The camps were established as part of the Defence Research Board's (DRB) scientific work on Ellesmere Island during the 1950s and 60s. They are still in use for park operations today. Each camp has an airstrip, and buildings serve as kitchens, accommodations, or storage.

Buildings

There are a total of 29 buildings in the park. The Facility Condition Index (FCI) for buildings is 'fair' and 'declining'. Tanquary Fiord is the main operations camp during the summer season. 7 buildings at Tanquary are available for visitors or other user groups (i.e., scientists, military). These include two accommodation buildings, a kitchen, outhouses, an interpretive centre and a solar shower. Many of the original DRB buildings are still in use for park operations today.

There are 9 buildings at Lake Hazen, including a laboratory owned by the University of Calgary as well as a shed that will require demolition. The buildings at Lake Hazen are frequently used by and shared with science groups in support of Quttinirpaaq's long standing history and mandate to foster scientific research in Canada's high arctic.

Ward Hunt Island has a camp with 7 buildings, including a laboratory owned and operated by Université Laval's Centre for Nordic Studies

Parks Canada has been able to maintain and upgrade infrastructure during periods of time when additional funding has been available, ex., the 2010-11 Arctic Research Infrastructure Fund. Since 2015, \$500,000 has been invested to upgrade infrastructure at Tanquary Fiord, the park's main operations base to support increased visitation and to meet Occupational Health and Safety requirements, using Federal Infrastructure Initiative. Plans are underway to address shortfalls in the other two camps, which are primarily used to support academic researchers and their science programs in the high Arctic.

Airstrips

Staff, scientists and visitors access the park by air, using one of the 3 airstrips available. A fourth airstrip exists at Fort Conger, a historic site within the park. This strip is rarely used and unmaintained. Maintenance on all airstrips has been sporadic, depending on staff availability and knowledge in the use of equipment. The FCI for 2 of the 4 airstrips is 'poor'. Due to weather and difficulties accessing the airstrip at Ward Hunt, it has yet to be assessed. Regular basic maintenance on the three airstrips is critical to perform safe park operations and to be able to safely and effectively deliver on all aspects of the Agency's mandate.

Other

Tanquary Fiord has a water reservoir built by the DRB in the 1960s. The reservoir is critical to park operations during the summer months. It was breached in 2011 and repaired temporarily by staff on site. While these repairs are still holding, the dam needs to be reinforced properly. The FCI for this structure 'poor'. Plans are underway to repair the reservoir by 2020 as well as to explore alternative water sources.

100		
Key	ieei	100
TZCV	100	160

Issue 1: Meeting obligations under
the Nunavut and Inuit Impact and
Benefit Agreements (IIBA)

Indigenous partnerships, providing economic opportunities for indigenous people and building capacity in the form of employment have all received a 'fair' rating. Community engagement, recruitment and contracting/procurement within a federal and land claim context are complex and the operational model and associated funding level of Quttinirpaaq limit the ability to deliver on the obligations outlined in the Nunavut and Inuit Impact and Benefit Agreements (IIBA).

*Note that the IIBA is currently undergoing a review as required by law every seven years. Whether this review will have an impact on the park is unknown at this time.

Issue 2: Delivery on asset maintenance

The overall rating for all assets in the park is either 'fair' or 'poor' with a downward trend. The current operational model and associated funding level of Quttinirpaaq put the Nunavut Field Unit and the Agency at risk with respect to the Health and Safety of staff and other users of the park's infrastructure. The park's assets play a critical role in the success of continuing existing collaborations with other stakeholders, such as the scientific community, the military as well as the visiting public. Engagement with the science community in particular is critical to the successful delivery of the park's El monitoring program. Providing adequate facilities to visitors is imperative to the continuing success of the visitor offer.

Issue 3: Impacts of climate change

Climate change poses a significant risk to Quttinirpaaq operations. Assets, cultural and natural resources, visitor and staff safety as well as the safety of other users (researchers, the military, other government bodies) are all at risk to be impacted by climate change in the future. No clear strategy or direction exists on how to assess, mitigate and address this risk.

Issue 4: Consideration of all park users & impacts on the park

Visits to the park are 'not rated' in this assessment. While actual visitor numbers are low, Quttinirpaaq has relatively high numbers of other users not captured. These are primarily military and scientific personnel. An average of 40-50 military personnel and 15 scientists use the park as well as its facilities every year, including Environment and Climate Change Canada staff. Tanquary Fiord regularly sees air traffic (landings and take-offs, refueling of aircraft, overnighting of personnel) in support of scientific and military activities in the vicinity. The funding model of Quttinirpaaq does not account for this added strain on staff and the park's infrastructure.

Appendix 1: Species at Risk Indicators

Species	Conservation target	Outcome
Porsild's Bryum (Haplodontium macrocarpum)	Survey site to determine baseline, identify threats	Not Initiated (Funding not available to date)
, ,	Develop long term monitoring program	Not Initiated (Baseline information required first)

1. Changes in species conservation status or trends

3 species at risk: Peary Caribou-endangered; Porsild's Bryum-threatened; Polar Bear-Special Concern.

Peary Caribou population trend is unknown. Porsild's Bryum has 8 populations located in 3 sites in the Tanquary Fiord area; trend unknown. Polar bear-Arctic Basin subpopulation is data deficient for population and trend.

2. Key information and threats

Porsild's Bryum: Specific threats for park population have not been identified. Overall species threats include recreational activities, stochastic events and climate change related factors such as drought (reduced water seepage) and temperature extremes.

Peary Caribou: Most serious threat is climate change. The identification of critical habitat is outstanding for the park area.

Polar Bear: The recent analysis of the sub-population (Kane Basin) density nearest to the Arctic Basin sub-population suggests a stable to increasing abundance with an increasing range. Impacts of climate change may initially benefit the Kane Basin sub population before causing negative effects.

3. Results of management actions

Porsild's Bryum: Populations have not been surveyed since 2004. Mitigation measures for outfitter business licences have been developed to ensure guides and their clients do not inadvertently impact the colonies.

4. Completion of recovery documents or other legal requirements

Porsild's Bryum: Approved Recovery Strategy. Action Plan awaiting posting. Critical habitat identified for park listed in Canada Gazette (January 2017). Peary Caribou: No approved Recovery Strategy or Action Plan.

Polar Bear: No approved management plan.

Legend

Trend\State	Good	Fair	Poor	Not Rated
Improving	1	*	↑	↑
Stable		**	\longleftrightarrow	\leftrightarrow
Declining	•	V		↓
Not Rated				N/R
Not Applicable				N/A

The 3 categories for Species at Risk reporting:

Reached: All actions are completed and conservation target is reached **Partial**: Some actions are completed but conservation target is not yet

reached

Not initiated: No actions have been implemented